Schedule of Proposed Main Modifications to the Regulation 19 Maidstone Borough Local Plan

March 2017

The Main Modifications which are proposed to be made to the Regulation 19 version of the Maidstone Borough Local Plan (which was dated February 2016) are set out in the schedule below.

The schedule includes the proposed Main Modifications which at this stage the Local Plan Inspector, Mr Robert Mellor BSC DIPTRP DIPDBE DMS MRICS MRTPI, considers will be necessary in order for him to be able to find the Local Plan sound and legally compliant. The proposed Main Modifications are put forward without prejudice to the Inspector's final conclusions on the Plan and they need to be subject to public consultation.

The public consultation on the proposed Main Modifications runs from Friday 31st March until 5pm on Friday 19th May 2017.

All duly made representations on the proposed Main Modifications received by 5pm on Friday 19th May 2017 will be sent to the Inspector for his consideration. Please note that representations must relate to the proposed Main Modifications Schedule and not to other, unchanged aspects of the Plan.


Text proposed to be deleted is shown as strikethrough and new text is shown as italic and underlined. Each proposed Main Modification is referenced for ease and also indicates its location in the submitted plan, a reference to its origin (PC/ ref) and a reason for the proposed Main Modification.

Main Modification Number	Related Policy Number	PC/ ref	Proposed Change text			Reason
MM1	Policy SS1 and supporting text	PC/2; PC/3; PC/77; PC/132; Action 7.2; Action 8.5; Action point 4.10	Amend 4.3; 4.8; 4.14; and Table 4.4 and Policy SS1 (1), (4), (8) and (10): 4.3 The Strategic Housing Market Assessment 2015 confirms the objectively assessed over the plan period 2011 to 2031 <i>is confirmed</i> as 18,560 <i>17,660</i> dwellings (928 <i>883</i> need is based on an analysis of national population projections with key local inputs, household formation rates and housing vacancy rates. The council will monitor the im objectively assessed housing need and respond as appropriate. The council does not whole need of 18,560 <i>17,660</i> dwellings because <i>at 1 April 2016, 2860</i> homes have al <i>and 5,475</i> have been granted planning permission on sites that are not yet completed made to the number of dwellings expected to be built on sites with planning permissis implementation of some planning permissions. The local plan allocates a further <i>5,15</i> broad locations for housing growth that can yield around <i>2,440</i> 3,500 dwellings. Addi <i>dwellings</i> 114 dwellings per annum from unidentified sites in the latter years of the p able to meet its objectively assessed housing need of 18,560 <i>17,660</i> dwellings in full, The housing trajectory (appendix A) demonstrates in detail how this need will be met <i>borough's housing land supply position as at 1 April 2016, which will be updated annu</i> <i>monitoring report. Any shortfall in supply will be addressed through the Local Plan report</i> <i>or housing</i>	dwellings per an including net mig pact of new data need to allocate I ready been built d. <u>A reduction of</u> on in order to allo 2 8,707 dwellings ng a windfall allo lan period, the c as set out in the <u>this is a 'snaps</u> <u>ally through the</u>	num ¹). This pration, releases on its and to meet the since 2011 or <u>5% has been</u> <u>ow for the non-</u> s, and identifies wance of <u>1,650</u> ouncil will be table below. <u>hot' of the</u> <u>authority's</u>	To update the housing and employment supply to reflect the Interim Findings. This is the key strategic policy of the Local Plan. Changes therefore required to demonstrate the Local Plan has been positively prepared and is justified, to reflect new evidence that justifies the strategy.
			Housing land supply	<u>Dwellings</u> <u>(net)</u>	<u>Dwellings</u> <u>(net)</u>	
			1 Objectively assessed housing need/ Local Plan housing target		18,560 <u>17,660</u>	
			2 Completed dwellings 2011 to 2015 <u>1 April 2011 to 31 March 2016</u>	2,341		
			3 <u>Extant</u> planning permissions <u>as at 1 April 2016</u> (including subject to S106 <u>and a</u>	2,907 <u>5,475</u>		

¹ As per 'Interim Findings from the Examination of the Maidstone Borough Local Plan', 22 December 2016.

1 Local Dian allocated -1	<u>scount</u>) to 30.11.15	a not included in line 2 should		
	•	<u>s not included in line 3 above)</u>	8,707 <u>5,150</u>	
5 Local Plan broad location		evelopment ²	3,500	
6 Windfall sites (2022-20)31) <u>contribution</u>		1,026 <u>1,650</u>	
7 Total housing land sup	ply			1 8,481 <u>17,575</u>
9 Housing land deficit 20	11/2031			565- (8
Table 4.1 Meeting objectiv		ed oorspace provision have been <u>re</u>	auiromonte con ho n	not in na
		nd, redevelopment and planning		
		in addition to what is available fi		
4.4 below as a net require	ement for the remaining	plan period. For industrial uses,	sufficient land is alre	ady ava
		t of floorspace which is forecast		
		, the required floorspace will be	<u>met, in part, through</u>	<u>develo</u> j
on windfall sites in additio	on to the specific allocation	ons in the Plan.		
	Offices (NIA)	Industry (GIA)	Warehousing (GIA)	
Gross requirement sqm	39,830	20,290	49,911	·
(2011-31)				
Supply	24,247	16,595	36,964	
			12 047 7 065	
Net requirement sqm	15,583	3695 <u>-18,610</u>	12,947 <u>7,965</u>	
(2016-31) Table 4.4 Net floorspace r 4.9 <u>In addition to establis</u> existing, established emp	equirement for offices, i hing the quantity of add loyment sites in the bord	ndustry and warehousing itional B class employment floors	space needed, an ass meeting future busir	ness nee
(2016-31) Table 4.4 Net floorspace r 4.9 <u>In addition to establis</u> <u>existing, established emp</u> <u>also completed. This ana</u>	requirement for offices, i hing the quantity of add loyment sites in the bord lysis identified that, with	ndustry and warehousing	space needed, an ass meeting future busir would lack a new, we	ness neer Il service
(2016-31) Table 4.4 Net floorspace r 4.9 <u>In addition to establis</u> <u>existing, established empraised completed. This anal</u> well connected mixed use	requirement for offices, i hing the quantity of add loyment sites in the bord lysis identified that, with business park which co	ndustry and warehousing itional B class employment floors ough and their continuing role in out further action, the borough	space needed, an ass meeting future busir would lack a new, we iding new offices, sm	<u>ess nee</u> ell service all busin
(2016-31) Table 4.4 Net floorspace r 4.9 <u>In addition to establis</u> <u>existing, established emplatso completed. This ana</u> <u>well connected mixed use</u> <u>orientated space, stand-a</u> <u>distribution businesses. The</u>	requirement for offices, i hing the quantity of add loyment sites in the bord lysis identified that, with business park which con lone industrial and manu- here is a gap in the bord	ndustry and warehousing itional B class employment floors ough and their continuing role in out further action, the borough uld be particularly aimed at prov ufacturing space built for specific ugh's portfolio of employment si	space needed, an ass meeting future busir would lack a new, we iding new offices, sm end users and small ites to be addressed	ness nee ell service all busir er scale and this
(2016-31) Table 4.4 Net floorspace r 4.9 <u>In addition to establis</u> existing, established empl also completed. This ana well connected mixed use orientated space, stand-a distribution businesses. The 'qualitative' need is disting	requirement for offices, i hing the quantity of add loyment sites in the bord lysis identified that, with business park which cou lone industrial and manu- here is a gap in the bord ct from the purely nume	ndustry and warehousing tional B class employment floors bugh and their continuing role in out further action, the borough Ild be particularly aimed at prov facturing space built for specific ugh's portfolio of employment si rical need identified through the	space needed, an ass meeting future busir would lack a new, we iding new offices, sm end users and small ites to be addressed forecast. The outcon	ness nee ell service all busin er scale and this ne is tha
(2016-31) Table 4.4 Net floorspace r 4.9 <u>In addition to establis</u> <u>existing, established empralso completed. This ana</u> <u>well connected mixed use</u> <u>orientated space, stand-a</u> <u>distribution businesses. Th</u> <u>'qualitative' need is disting</u> <u>Local Plan allocates more</u>	requirement for offices, i hing the quantity of add loyment sites in the bord lysis identified that, with business park which con lone industrial and manu here is a gap in the bord ct from the purely nume land than the purely nume	ndustry and warehousing itional B class employment floors ough and their continuing role in out further action, the borough uld be particularly aimed at prov ifacturing space built for specific ugh's portfolio of employment si rical need identified through the meric requirement for offices, ind	space needed, an ass meeting future busir would lack a new, we iding new offices, sm end users and small ites to be addressed forecast. The outcon dustry and warehous	ness nee ell service all busir er scale and this ne is tha ing woul
(2016-31) Table 4.4 Net floorspace r 4.9 <u>In addition to establis</u> <u>existing, established empla</u> <u>also completed. This anal</u> <u>well connected mixed use</u> <u>orientated space, stand-a</u> <u>distribution businesses. Th</u> <u>'qualitative' need is disting</u> <u>Local Plan allocates more</u> <u>to ensure that the right ty</u>	requirement for offices, i hing the quantity of add loyment sites in the bord lysis identified that, with business park which con lone industrial and manu here is a gap in the bord ct from the purely nume land than the purely nume land than the purely nume	ndustry and warehousing itional B class employment floors ough and their continuing role in out further action, the borough ufacturing space built for specific ugh's portfolio of employment si rical need identified through the meric requirement for offices, ind mount of land is delivered. The	space needed, an ass meeting future busir would lack a new, we iding new offices, sm end users and small ites to be addressed forecast. The outcon dustry and warehous e local plan allocates	ness need all service all busin er scale and this ne is tha sufficien
(2016-31) Table 4.4 Net floorspace r 4.9 <u>In addition to establis</u> <u>existing, established empt</u> <u>also completed. This ana</u> <u>well connected mixed use</u> <u>orientated space, stand-a</u> <u>distribution businesses. Th</u> <u>'qualitative' need is disting</u> <u>Local Plan allocates more</u> <u>to ensure that the right ty</u> to provide for offices, indu	requirement for offices, i hing the quantity of add loyment sites in the bord lysis identified that, with business park which cou lone industrial and manu here is a gap in the bord ct from the purely nume land than the purely nume land than the purely nume strial and warehousing	ndustry and warehousing tional B class employment floors bugh and their continuing role in out further action, the borough uld be particularly aimed at prov ifacturing space built for specific ugh's portfolio of employment si rical need identified through the meric requirement for offices, inco mount of land is delivered. The meeds and medical use. With res	space needed, an ass meeting future busir would lack a new, we iding new offices, sm end users and small ites to be addressed forecast. The outcon dustry and warehous clocal plan allocates pect to offices, a res	ness need all service all busin er scale and this ne is that ing would sufficien tricted le
(2016-31) Table 4.4 Net floorspace r 4.9 <u>In addition to establis</u> existing, established empt also completed. This ana well connected mixed use orientated space, stand-a distribution businesses. The 'qualitative' need is disting Local Plan allocates more to ensure that the right ty to provide for offices, indu- office demand and take up	requirement for offices, i hing the quantity of add loyment sites in the bord lysis identified that, with business park which con lone industrial and manu- here is a gap in the bord ct from the purely nume land than the purely nume land than the purely nume land than the purely nume strial and warehousing p within the market has	ndustry and warehousing itional B class employment floors bugh and their continuing role in out further action, the borough ild be particularly aimed at prov ifacturing space built for specific ugh's portfolio of employment si rical need identified through the meric requirement for offices, inc mount of land is delivered. The needs and medical use. With res been demonstrated over an external	space needed, an ass meeting future busin would lack a new, we iding new offices, sm end users and small ites to be addressed forecast. The outcon dustry and warehous be local plan allocates pect to offices, a resi ended period by pers	<u>ess nee</u> <u>ell servic</u> <u>all busir</u> <u>er scale</u> <u>and this</u> <u>and this</u> <u>ne is tha</u> <u>ing woul</u> sufficien tricted le istently l
(2016-31) Table 4.4 Net floorspace r 4.9 <u>In addition to establis</u> <u>existing, established empla</u> <u>also completed. This anal</u> <u>well connected mixed use</u> <u>orientated space, stand-a</u> <u>distribution businesses. Th</u> <u>'qualitative' need is disting</u> <u>Local Plan allocates more</u> <u>to ensure that the right ty</u> to provide for offices, indu- office demand and take u vacancy rates and unbuilt	requirement for offices, i hing the quantity of add loyment sites in the bord lysis identified that, with business park which con lone industrial and manu- here is a gap in the bord ct from the purely nume land than the purely nume land than the purely nume strial and warehousing p within the market has permissions. This trend	ndustry and warehousing tional B class employment floors bugh and their continuing role in out further action, the borough uld be particularly aimed at prov ifacturing space built for specific ugh's portfolio of employment si rical need identified through the meric requirement for offices, inco mount of land is delivered. The meeds and medical use. With res	space needed, an ass meeting future busin would lack a new, we iding new offices, sm end users and small ites to be addressed forecast. The outcon dustry and warehous be local plan allocates pect to offices, a rest ended period by pers ast, including in more	<u>ess nee</u> <u>ell service</u> <u>eall busin</u> <u>er scale</u> <u>and this</u> <u>ne is tha</u> <u>ing would</u> sufficien tricted le istently he e local lo
(2016-31) Table 4.4 Net floorspace r 4.9 <u>In addition to establis</u> <u>existing, established empt</u> <u>also completed. This ana</u> <u>well connected mixed use</u> <u>orientated space, stand-a</u> <u>distribution businesses. Th</u> <u>'qualitative' need is distinu</u> <u>Local Plan allocates more</u> <u>to ensure that the right ty</u> to provide for offices, indu office demand and take up vacancy rates and unbuilt such as Kings Hill, Ashford considerable supply of data	requirement for offices, i hing the quantity of add loyment sites in the bord lysis identified that, with business park which con lone industrial and manu- here is a gap in the bord ct from the purely nume land than the purely nume land than the purely nume strial and warehousing p within the market has permissions. This trend d and Ebbsfleet, and is u	ndustry and warehousing <u>tional B class employment floors</u> <u>bugh and their continuing role in</u> <u>out further action, the borough</u> <u>ud be particularly aimed at prov</u> <u>ufacturing space built for specific</u> <u>ugh's portfolio of employment si</u> <u>rical need identified through the</u> <u>meric requirement for offices, inc</u> <u>mount of land is delivered.</u> The <u>been demonstrated over an exte</u> is replicated across the South E nlikely to <u>may not</u> change in the within the town centre there are	space needed, an ass meeting future busin would lack a new, we iding new offices, sm end users and small tes to be addressed forecast. The outcom dustry and warehous e local plan allocates pect to offices, a rest ended period by pers ast, including in more e short term. Howeve	<u>ess nee</u> all service all busin <u>er scale</u> and this <u>ne is tha</u> ing woul sufficien tricted le istently le istently le istently le courage
(2016-31)Table 4.4 Net floorspace r4.9 In addition to establis existing, established empl also completed. This anal well connected mixed use orientated space, stand-a distribution businesses. Th 'qualitative' need is disting Local Plan allocates more to ensure that the right ty to provide for offices, indu office demand and take u vacancy rates and unbuilt such as Kings Hill, Ashford considerable supply of date	requirement for offices, i hing the quantity of add loyment sites in the bord lysis identified that, with business park which con lone industrial and manu- here is a gap in the bord ct from the purely nume land than the purely nume land than the purely nume strial and warehousing p within the market has permissions. This trend d and Ebbsfleet, and is u ted and outmoded stock ty stock <u>and also to fost</u>	ndustry and warehousing itional B class employment floors bugh and their continuing role in out further action, the borough uld be particularly aimed at proven ufacturing space built for specific ugh's portfolio of employment sing rical need identified through the meric requirement for offices, incom- mount of land is delivered. The meeds and medical use. With reserve been demonstrated over an externation is replicated across the South E nlikely to may not change in the within the town centre there are priced across the South E	space needed, an ass meeting future busin would lack a new, we iding new offices, sm end users and small tes to be addressed forecast. The outcom dustry and warehous e local plan allocates pect to offices, a rest ended period by pers ast, including in more e short term. Howeve	<u>ess nee</u> all service all busin <u>er scale</u> and this <u>ne is tha</u> ing woul sufficien tricted le istently le istently le istently le courage

² Figures include only 500 dwellings of the 1,300 dwellings identified at the broad location of Invicta Park Barracks. The council is working with the MoD to bring forward the release date of this site.



	4.14 Rural service centres have constraints to development. All the rural service centres sit within landscape which is in good condition and has high landscape sensitivity with the exception of the Harrietsham to Lenham Vale. The
	location of Lenham and Harrietsham within the setting of the Kent Downs Area of Outstanding Natural Beauty makes this an area sensitive to change. Headcorn is surrounded on three sides by the functional floodplain of the River Beult
	and its tributaries and. has limitations in respect of sewer and sewerage treatment capacity.
	and its tributaries and. has initiations in respect of sewer and sewerage treatment capacity.
	Amend Policy SS1 Maidstone Borough Spatial Strategy:
	1. Between 2011 and 2031 provision is made through the granting of planning permissions and the allocation of sites for:
	i. 18,560 <u>17,660</u> new dwellings;
	ii. 187 Gypsy and Traveller pitches and 11 Travelling Showpeople plots;
	iii. 39,830m2 floorspace for office use;
	iv. 20,290m2 floorspace for industrial use;
	v. 49,911m2 floorspace for warehousing use;
	vi. 98,000m2 floorspace for medical use;
	vii. 6,100m2 floorspace for retail use (convenience goods); and
	viii. 23,700m2 floorspace for retail use (comparison goods).
	2. New land allocations that contribute towards meeting the above provisions are identified on the policies map.
	3. An expanded Maidstone urban area will be the principal focus for development in the borough. Best use will be
	made of available sites within the urban area. Regeneration is prioritised within the town centre, which will continue to
	be the primary retail and office location in the borough. Strategic locations to the north west and south east of the
	urban area provide for substantial residential development and junction 7 of the M20 motorway is identified as a
	strategic location for additional business provision in association with a new medical campus.
	4. A prestigious business park at Junction 8 of the M20 that is well connected to the motorway network will provide for
	a range of job needs up to 2031. The site will make a substantial contribution to the need for new office space in the
	borough as well as meeting the 'qualitative' need for a new, well serviced and well connected mixed use employment
	site suitable for offices, industry and warehousing and will thereby help to diversify the range of sites available to new
	and expanding businesses in the borough to help accommodate future demand.
	5. Harrietsham, Headcorn, Lenham, Marden and Staplehurst rural service centres will be the secondary focus for
	housing development with the emphasis on maintaining and enhancing their role and the provision of services to meet
	the needs of the local community. Suitably scaled employment opportunities will also be permitted.
	6. The larger villages of Boughton Monchelsea, Coxheath, Eyhorne Street (Hollingbourne), Sutton Valence and Yalding
	will be locations for limited housing development consistent with the scale and role of the villages.
	7. Durad lagetians for significant beyoing enough likely to some forward in the later above of the also region and
	7. Broad locations for significant housing growth likely to come forward in the later phases of the plan period are
	identified at Invicta Park Barracks, in the town centre and at Lenham.
	8. Suitably Small scaled employment opportunities will be permitted at appropriate locations to support the rural
	economy (in accordance with policy DM41).
	economy (in accordance with policy DM+1).
	9. In other locations, protection will be given to the rural character of the borough avoiding coalescence between
	settlements, including Maidstone and surrounding villages, and Maidstone and the Medway Gap/Medway Towns
	conurbation.
	10.The green and blue network of multi-functional open spaces, rivers and water courses, will generally be maintained
	and enhanced where appropriate; and the Kent Downs Area of Outstanding Natural Beauty and its setting, the setting
<u> </u>	

11112	Key Diagram	PC/86	of the High Weald Area of Outstanding Natural Beauty, and landscapes of local value will be conserved and maintained <u>enhanced</u> . 11. Supporting-Infrastructure <u>schemes that</u> will be bought forward in a timely way to provide for the needs arising from development <u>will be supported</u> . <u>New residential and commercial development will be supported if sufficient</u> infrastructure capacity is either available or can be provided in time to serve it. Amend Appendix A Housing Trajectory to reflect changes to Table 4.1 Amend the Key Diagram to show Lenham as a broad location in addition to its Rural Service Centre status, and reflect the change in the legend of the Key Diagram.	Reflection of a change in approach for Lenham as a Broad Location (Policy SP8 and H2(3)), required to demonstrate the Local Plan has been positively prepared, <u>consistent with national</u> <u>policy</u> , is justified and effective.
	Introducti on paragraph 1.17 and Policy SS1 supporting text	PC/118	 Amend paragraph 1.17 and move to paragraph 4.1 to state: 1.17 The policies within the Maidstone Borough Local Plan comprise: 4.1 To deliver the Spatial Vision and Spatial Objectives outlined in chapter 3 of the Local Plan a number of strategic policies have been identified. The strategic policies are contained within this chapter and set out the overall approach towards providing new homes, jobs, infrastructure and community facilities over the plan period to 2031. These policies form the basis of this Local Plan's policy framework, as well as providing the core principles that planning applications and Neighbourhood Plans are expected to generally conform with. The Strategic policies set out: The borough wide spatial strategy which sets development targets; and explains the factors that influence the distribution of development; Spatial policies that focus on Maidstone urban area, Maidstone town centre, rural services centres, larger villages and the countryside; A settlement strategy for the direction and distribution of development across the Borough, amplified by a series of area based strategies for Maidstone urban area, the rural service centres, larger villages and the countryside; Specific site allocation policies that set criteria for development sites: housing (including future broad locations for growth), Gypsy and Traveller pitches, employment, retail and mixed use; Development management policies that apply ocross the borough, within Maidstone urban area, Maidstone town centre, rural service centres, larger villages and the countryside; Strategic policies for housing mix, affordable housing, economic development, retail and ellocations; Strategic policies in this chapter are underpinned by strategic site allocation policies (set out in chapter 5) which detail specific site based criteria for new development (housing, employment, Gypsy & Traveller, retail & mixed use and employment) against which planning appli	To ensure consistency with national policy and to clarify the relationship between local and neighbourhood plans.

			<u>4.4 Chapter 7 sets out the monitoring and review for the Local Plan to ensure that the plan is delivering the amount and type of development that is required by the strategic policies.</u>	
			Housing and economic development targets	
			4. <u>15</u> One of the principal aims of the local plan is to set out clearly the council's proposals for the spatial distribution of development throughout the borough based on the vision and objectives of the plan. This section determines the housing and economic development targets for the plan period (2011 to 2031) and describes the council's approach to the distribution of development. The justification for this approach has been derived from	
	Policy SP1, SP2, SP3 and SP6, SP7, SP9, SP10, SP13, SP15 and supporting text	PC/5 PC/4 PC/6 and PC/7 PC/10 PC/11, PC/13, PC/15, PC/16, PC/18	Additional criterion at SP1(3)(v)(e) to read: "Improvements to health infrastructure including extensions and/or improvements at Brewer Street Surgery, Bower Mount Medical Centre, The Vine Medical Centre, New Grove Green Medical Centre, Bearsted Medical Practice and Boughton Lane Surgery" Additional criterion at SP2(3)(iv) to read: "Improvements to health infrastructure including extensions and/or improvements at Barming Medical Practice, Blackthorn Medical Centre, Aylesford Medical Centre and Allington Park or Allington Clinic" Additional criterion at SP3(3) (v) to read: "Improvements to health infrastructure including extensions and/or improvements at The Mote Medical Practice, Orchard Medical Centre, Wallis Avenue Surgery and Grove Park Surgery" Amend criterion SP3(3)(ii) to read: "New two form entry primary schools on sites H1(5) and H1(10) and expansion of an existing primary school within south east Maidstone. Additional criterion at SP6(3)(iv) to read: "Improvements to health infrastructure including extension and/or improvements at Glebe Medical Centre." Additional criterion at SP6(3)(iv) to read: "Improvements to health infrastructure including extension and/or improvements at Headocan Surgery." Additional criterion at SP7(4)(v) to read: "Improvements to health infrastructure including extension and/or improvements at Headocal Centre." Additional criterion at SP9(4)(iv) to read: "Improvements to health infrastructure including extension and/or improvements at Maden Medical Centre." Additional criterion at SP10(4)(iv) to read: "Improvements to health infrastructure including extension and/or improvements at Staplehurst Medical Centre." Additional criterion at SP13(3)(iii) to read: "Improvements to health infrastructure including extension and/or improvements at Orchard Medical Centre." Additional criterion at SP13(3)(iii) to read: "Improvements to health infrastructure including extension and/or improvements at Orchard Medical Centre." Additional criterion at SP15(3) to read: "Ymprovements to health inf	Change to policy to reflect updated assessment of infrastructure requirements, and to ensure the Local Plan is positively prepared.
			Practice."	
MM5	Policy SP1(3)(i)		Approximately $\frac{1,859}{1,846}$ new dwellings will be delivered on $\frac{24}{23}$ sites in accordance with policies H1(11) <u>to</u> <u>H1(28), and H1(30)</u> to H1(32), and policies RMX1(2) to RMX1(3)	To reflect Interim Findings
MM6	Policy SP3(3)(i)		Amend para 3 (i) to state: Highway and transport infrastructure improvements including: junction improvements, a new roundabout and capacity improvements on the A274 Sutton Road incorporating bus prioritisation measures, the installation of an extended bus lane in Sutton Road, together with improved pedestrian and cycle access	To reflect Interim Findings

MM7	Policy SP7 supporting	Action 7.2	Paragraph 5.50 and Policy SP7, add additional criterion text regarding sewerage network capacity
	text		<u>Headcorn is surrounded on three sides by the functional floodplain of the River Beult and its tributaries and ac</u> <u>capacity will be required in the sewer network and may be required at the wastewater treatment works in the</u> <u>to 2031</u> .
			Additional criterion at SP7(4)(iv) to read: " <u>Additional capacity will be required in the sewer network and at the</u> wastewater treatment works if required in the period to 2031."
MM8	Policy SP8 and supporting text	PC/12 and PC/85	Amend para 5.52 as follows: 5.52 It is recognised that the location of Lenham within the setting of the Kent Downs Area of Outstanding Na Beauty makes this an area sensitive to change. The benefits of selecting this most sustainable of all the rural centres is considered on balance to outweigh the potential negative impacts on the landscape. The precise sca location of future development will depend on further studies to assess the impact of development on the env and to identify the mitigation measures necessary for any proposals to proceed. The precise scale will also de the progress being made towards meeting the housing target as the local plan comes forward for review. Rec the need to avoid <i>large scale development in the Kent Downs Area of Outstanding Natural Beauty and</i> coalesce the village of neighbouring Harrietsham, land at Lenham is available to the east and west of the village that h potential to deliver in the region of 1,500 1,000 dwellings.
			Additional criterion at SP8(4)(iii) to read: " <i>Improvements to health infrastructure including extension and/or</i> <i>improvements at The Len Valley Practice.</i> "
			Amendments to Policy SP8:
			(1) In addition toapproximately 165 <u>155</u> new dwellings
			(6) Lenham is also identified as a broad location for growth for the delivery of approximately 1,500 1000 dwo post April 2021 in the latter period of the plan, in accordance with policy H2(3). Master planning of the area w essential to achieve a high quality design and layout, landscape and ecological mitigation, and appropriate pro supporting physical, social and green infrastructure. Housing site allocations and associated infrastructure requirements will be made through the Lenham Neighbourhood Plan or through the Local Plan review to be ac April 2021. Housing sites should avoid significant adverse impact on the setting of the AONB and coalescence neighbouring Harrietsham.
MM9	Policy SP12		(1) In addition approximately 193 118 new dwellings will be delivered on six five allocated sites (policies H1 H1(54) to H1(57))
			(3)(ii) A minimum of $\frac{1.79}{0.30}$ hectares of publicly accessible open space will be provided.
MM10	Policy SP16	PC/19	Amend Policy SP16(1) as follows:
			In addition approximately $\frac{265}{65}$ new dwellings will be delivered on two-one allocated sites <u>site</u> (policies <u>po</u> H1(67) and RMX1(4)).
			Combine Policy SP16 criteria 2 and 3, as per other SP policies and include health infrastructure criterion so th policy reads as below:
			Amend Policy SP6(2) as follows:
			Key infrastructure requirements for Yalding include:

	Clarification
<u>dditional</u> 	
2	
atural service ale and ironment pend on ognising ence with as	Change in approach for Lenham Rural Service Centre as a Broad Location (Policy SP8 and H2(3)), which is required to demonstrate the Local Plan has been positively prepared, is justified and effective.
	Reduction of 10 units for H1(42) and reflection of Interim Findings on Lenham Broad Location
ellings vill be ovision of	
<u>lopted by</u> e with	
.(52) <u>and</u>	Deletion of H1(53) for 75 dwellings. To reflect Interim Findings.
<u>olicy</u> at the	Change to policy to reflect updated assessment of infrastructure requirements, and to ensure the Local Plan is positively prepared. Interim Findings - Delete RMX1(4) for
	200 dwellings

			 (i) Improvements to highway and transport<u>ation</u> infrastructure will be made in accordance with individual site criteria set out in policies <u>policy</u> H1(67) and RMX1 (4). Key schemes include junction improvements, a variety of measures to improve sustainable transport infrastructure, and improvements to pedestrian access. (ii) <u>Improvements to health infrastructure including extension and/or improvements at Yalding GP Practice.</u> (iii) A minimum of 4.4 hectares of publically accessible open space will be provided." 	
MM11	Policy	PC/128;	Amend SP17 as follows	Changes required for
	SP17 and	Action	Policy SP17 The Countryside	consistency with
	supporting	11.6	The countryside	national policy for
	text			rural development,
			Kent Downs Area of Outstanding Natural Beauty and its setting	landscape and Green Belt, and to ensure
			5.77 A large part of the northern part of the borough lies within the Kent Downs Area of Outstanding Natural Beauty	that the policy is
			(AONB). This is a visually prominent landscape that contributes significantly to the borough's high quality of life. It is	justified.
			an important amenity and recreation resource for both Maidstone residents and visitors and forms an attractive	
			backdrop to settlements along the base of the Kent Downs scarp. It also contains a wide range of natural habitats and	
			biodiversity. Designation as an AONB confers the highest level of landscape protection and one which the council has a	
			statutory duty to_ conserve and enhance have regard to the purposes of the designation including the great weight <u>affording in national policy to its conservation and enhancement [1].</u> Within the AONB, the Management Plan provides	
			a framework for objectives to conserve and enhance <u>conserving and enhancing</u> the natural beauty of the area. The	
			council has adopted the Management Plan and will support its implementation. Open countryside to the immediate	
			south of the AONB forms a large extent of the setting for this designation. In Maidstone this is a sensitive landscape	
			that is coming under threat from inappropriate development and is viewed as a resource that requires conservation	
			and enhancement where this supports the purposes of the AONB.	
			5.78 The council will ensure proposals conserve and enhance the natural beauty, distinctive character, biodiversity and setting of the AONB, taking into account the economic and social well-being of the area. Rural diversification and land-based businesses in the Kent Downs AONB will only be acceptable where they help improve the special character of the AONB and are in accordance with the Kent Downs AONB Management Plan, supporting guidance and position statements. Economic development within the AONB should be located in existing traditional buildings of historic or vernacular merit in smaller settlements, farmsteads or within groups of buildings in sustainable locations.	
			5.79 New development in the AONB <u>should demonstrate that it meets the requirements of national policy. needs to</u>	
			respect the vernacular architecture, settlement character and the natural beauty of the local landscape. This will	
			require high quality designs as set out in policy DM34. To help developers produce designs of a suitably high quality, the council will continue to encourage the use of the Kent Downs AONB Unit's design guidance and publications.	
			5.80 The above considerations apply equally to the setting of the Kent Downs AONB. The Kent Downs AONB	
			Management Plan 2014-2019 states that the setting of the Kent Downs AONB is 'broadly speaking the land outside the	
			designated area which is visible from the AONB and from which the AONB can be seen, but may be wider when	
			affected by intrusive features beyond that.' It makes it clear that it is not formally defined or indicated on a map.	
			5.81 The foreground of the AONB and the wider setting is taken to include the land which sits at and beyond the foot	
			of the scarp slope of the North Downs and the wider views thereof. It is countryside sensitive to change, with a range	
			of diverse habitats and landscape features, but through which major transport corridors pass. Conservation and	
			enhancement of <u>Having due regard to</u> this area the purposes of the designation is also part of the council's statutory	
			duty <u>under the Countryside and Rights of Way Act 2000.</u> and is covered under the guidance set out in nNational policy (National Planning Policy Framework and National Planning Practice Guidance <u>) directs that great weight should be</u>	
			given to conserving landscape and scenic beauty in the AONB. However, proposals which would affect the setting of	
			the AONB are not subject to the same level of constraint as those which would affect the AONB itself. The duty is	
			relevant to proposals outside the boundary of the AONB which may have an impact on the statutory purposes of the	

<u>AONB.</u> The weight to be afforded to potential impact on the setting will depend on the significance of the impact. Matters such as the size of proposals, their distance, incompatibility with their surroundings, movement, reflectivity and colour are likely to affect impact. The Kent Downs AONB Management Plan advises that 'where the qualities of the AONB which were instrumental in reasons for its designation are affected, then the impacts should be given considerable weight in decisions. This particularly applies to views to and from the scarp of the North Downs.' It is considered therefore that it is not necessary to formally define the setting of the Kent Downs AONB and that the impact of development can be appropriately assessed through the criteria of the policy.
<u>Metropolitan Green Belt</u> 5.83 Green Belts afford protection to the countryside from inappropriate development, and policies for their protection are set out in the National Planning Policy Framework. A small area (5.3km2) on the western edge of the borough is included within the Metropolitan Green Belt. The designation extends up to the borough boundary, contiguous with the Green Belt boundary in Tonbridge and Malling Borough Council's administrative area; and lies between Teston and Wateringbury and west of the River Medway, which includes the settlements of Nettlestead and Nettlestead Green. The Council has undertaken a review of its Green Belt boundary (Maidstone Borough Council Metropolitan Green Belt Review, January 2016), which concluded there were no exceptional circumstances for revising the Green Belt boundaries within the borough.
Landscapes of local value 5.88 The Low Weald covers a significant proportion of the countryside in the rural southern half of the borough. The Low Weald is recognised as having distinctive landscape features: the field patterns, many of medieval character, hedgerows, stands of trees, ponds and streams and buildings of character should be protected, maintained <u>conserved</u> and enhanced where appropriate.
Policy SP17 The Countryside
The countryside is defined as all those parts of the plan area outside the settlement boundaries of the Maidstone urban area, rural service centres and larger villages defined on the policies map.
 Provided <u>Development</u> proposals <u>in the countryside will not be permitted unless they accord with other policies in</u> <u>this plan and</u> do <u>they will</u> not <u>result in</u> harm <u>to</u> the character and appearance of an <u>the</u> area. , the following types of development will be permitted in the countryside: Small-scale economic development, including development related to tourism and open-air recreation, through:
a. The re-use or extension of existing buildings;
b. The expansion of existing businesses; or
c. Farm diversification schemes; <u>or</u>
ii. Small-scale residential development necessary to:
a. Meet a proven essential need for a rural worker to live permanently at or near their place of work;
b. Meet a proven need for Gypsy and Traveller accommodation; or
c. Meet local housing needs; and
iii. Development demonstrated to be necessary for agriculture or forestry.
2. Where proposals meet criterion 1, development in the countryside will be permitted if: i. The type, siting, materials and design, mass and scale of development and the level of activity maintains, or where possible, enhances local distinctiveness including landscape features; and

			 ii. Impacts on the appearance and character of the landscape can be appropriately mitigated. Suitability and r mitigation will be assessed through the submission of Landscape and Visual Impact Assessments to support development proposals in appropriate circumstances. 3. The loss of local shops and community facilities which serve villages will be resisted. In all cases, another be community use should be sought before permission is granted for the removal of these facilities; 2. <u>Agricultural Pp</u>roposals will be supported which facilitate the efficient use of the borough's significant agriculand and soil resource provided any adverse impacts on the appearance and character of the landscape can be appropriately mitigated; 4. The distinctive character of the Kent Downs Area of Outstanding Natural Beauty and its setting, the setting of the High Weald Area of Outstanding
			Natural Beauty and the extent and openness of the Metropolitan Green Belt will be rigorously conserved, maintained and enhanced where appropriate;
			3. Great weight should be given to the conservation and enhancement of the Kent Downs Area of Outstandin
			Beauty ; 4 Proposals should not have a significant adverse impact on the settings of the Kent Downs Area of Outstandi
			<u>Natural Beauty or the High Weald Area of Outstanding Natural Beauty;</u> 5 The extent and openness of the Metropolitan Green Belt will be rigorously protected; Green Belt is shown on
			Policies Map and development there will be managed in accordance with national policy for the Green Belt;
			6. The <u>distinctive landscape character of the</u> Greensand Ridge, Medway Valley, Len Valley, Loose Valley, and I Weald as defined on the policies map, will be conserved, maintained and enhanced where appropriate as land local value;
			7. Development in the countryside will retain the setting of and separation of individual settlements; and 9. Natural and historic assets, including characteristic landscape features, wildlife and water resources, will be
			protected from damage with any unavoidable impacts mitigated.
			Account should be taken of the Kent Downs Area of Outstanding Natural Beauty Management Plan and the Ma Borough Landscape Character Guidelines supplementary planning document.
			[1] s85 Countryside and Rights of Way Act 2000
MM12	SP18 - New	PC/130	Addition of a new policy as follows: Policy SP 18 – the Historic Environment
	Strategic Policy for		Maidstone borough has been shaped and influenced by a long past history, the legacy of which is a strong and
	the		cultural heritage. Brewing, paper making and shipping along the Medway have been notable industrial influer
	Historic		the borough's heritage. The borough's varied geology has been the source of locally distinctive building mater
	Environme nt		<u>namely Kentish ragstone, Wealden clay for brick and tile making and oak from the Wealden forests used in th</u> construction of timber-framed buildings and weather boarding.
			<u>The diversity of heritage assets is recognised through designations made at the national level by Historic Englo as listed buildings, scheduled ancient monuments and historic parks and gardens and also those identified mo</u>
			such as conservation areas, the parks and gardens included in the Kent Gardens Compendium and locally lis
			buildings. The term 'heritage asset' is defined in the Framework and, in addition to these 'designated' assets,
			encompasses features of more localised significance, so called 'non-designated' heritage assets.
			<u>Collectively these heritage assets contribute to the strong sense of place which exists across the borough. This inheritance also has wider economic, social and cultural benefits. The Archbishop's Palace and Leeds Castle ar</u>
			particularly high profile examples which help to drive tourism in the borough. Mote Park is an historic park wh local residents and visitors value highly as a popular recreational resource. Historic features such as buildings,
			traditional field enclosures and monuments are also integral to the borough's high quality landscape, particula
			enjoyed by users of the borough's extensive public rights of way network.
			This rich historical resource is, however, vulnerable to damage and loss. This importance is signified by the factor heritage assets are inherently irreplaceable; once lost they are gone forever. Through the delivery of its Local

required	
eneficial	
ıltural e	
<u>g Natural</u>	
ng	
the	
Low scapes of	
<u>,</u>	
aidstone	
<u>d rich</u> nces on rials, e land such pre locally	Changes required to ensure that the Local Plan is positively prepared and justified, and to provide a positive strategy for the historic environment to ensure consistency with national policy.
<u>sted</u>	
is historic re two hich both Arly	
act that ' Plan,	

			and its wider activities, the Council will act to conserve and enhance the borough's heritage assets.	
			Policy SP 18 – the Historic Environment	
			To ensure their continued contribution to the quality of life in Maidstone borough, the characteristics, distinctiveness,	
			diversity and quality of heritage assets will be protected and, where possible, enhanced. This will be achieved by the	
			Council encouraging and supporting measures that secure the sensitive restoration, reuse, enjoyment, conservation	
			and/or enhancement of heritage assets, in particular designated assets identified as being at risk, to include;	
			o collaboration with developers, landowners, parish councils, groups preparing neighbourhood plans and heritage	
			bodies on specific heritage initiatives including bids for funding;	
			o <u>through the development management process, securing the sensitive management and design of development</u>	
			which impacts on heritage assets and their settings;	
			o through the incorporation of positive heritage policies in neighbourhood plans which are based on analysis of locally	
			important and distinctive heritage; and	
			o <u>ensuring relevant heritage considerations are a key aspect of site masterplans prepared in support of development</u>	
			allocations and broad locations identified in the Local Plan.	
	SP23 -	PC/118;	New strategic policy by merging Policy DM24 criteria 1 and 2 with Policy DM25 criterion 1 to read:	Changes to reflect
MM13	New	Action	New strategic policy by merging Policy DM24 criteria 1 and 2 with Policy DM25 criterion 1 to read.	revised structure of
	Strategic	2.3	Policy SP23	the Local Plan and t
	Policy	2.5	Sustainable transport	ensure consistency
	FOICY			with national policy
			1. Working in partnership with Kent County Council (the local highway authority), Highways England, infrastructure	
			providers and public transport operators, the Borough Council will <u>manage any negotiations and agreements regarding</u>	
			schemes for mitigating the impact of development where appropriate on the local and Strategic Road Network and	
			facilitate the delivery of transport improvements to support the growth proposed by the local plan. An Integrated	
			Transport Strategy prepared by the Council and its partners <u>adopted in September 2016</u> will have <u>has</u> the aim of	
			facilitating economic prosperity and improving accessibility <u>and modal shift</u> across the borough and to Maidstone town	
			centre, in order to promote the town as a regionally important transport hub.	
			2. In doing so, the council and its partners will:	
			i. Ensure the transport system supports the growth projected by Maidstone's Local Plan and facilitates economic	
			prosperity;	
			ii. Manage Deliver modal shift through managing demand on the transport network through enhanced public	
			transport and the continued Park and Ride services and walking and cycling improvements;	
			iii. Improve highway network capacity and function at key locations and junctions across the borough;	
			iv. Manage parking provision in the town centre and the wider borough to ensure it is fair and proportionate and	
			supports demand management;	
			v. Improve transport choice across the borough and seek to influence travel behaviour;	
			vi. Protect and enhance public rights of way;	
			vii. Develop Deliver strategic and public transport links to and from Maidstone, including increased bus service	
			frequency along the radial routes into the town centre and its railway stations, particularly in the morning and	
			evening peak travel times;	
			viii. Work with landowners and public transport operators to secure the provision of a new bus interchange	
			facility that is more accessible, user-friendly and fit for purpose;	
			ix. Work with service providers to improve bus links to the rural service centres and larger villages, including	
			route options and frequency;	
			x. Improve strategic links to Maidstone across the county and to wider destinations such as London;	
			xi. Ensure the transport network provides inclusive access for all users; and	
			xii. Address the air quality impact of transport.	
			1 <u>3</u> . Within the bus and hackney carriage corridors, as defined on the policies map, the council and the highway authority will develop preference measures to improve journey times and reliability and make public transport more	

			ii. Pric iii. Enl disabi <u>The Infrastru</u> <u>necessary in</u> Insert parag Amend para The ITS will commuters i the service. <u>The Council</u>	oritisat hancec ilities. <u>ructure</u> <u>nfrastru</u> graphs agraph seek t into the <i>seek</i> t	<u>e Delivery Pla</u> <u>sucture schen</u> 17.120 to 1 17.134 to re to retain the to retain the to continue to ret	inable trans d access fac an will supp nes will be 7.151 (inclu ead: existing sit re. Bus price view and in	<u>sport mode</u> cilities and <u>port the imp</u> <u>delivered.</u> usive) as th tes at Willir brity measu <u>mprove the</u>	es along rad information <u>plementatio</u> he supportion ngton Stree ures will also	n systems fo n systems fo <u>n of the Loca</u> ng text to Po t and Londor to be provided	vithin traff r passenge <u>al Plan and</u> olicy SP23 - n Road. All d on Park a <u>iveness of</u>	ers, includi outlines h - Sustainal sites are a and Ride re Park and F	ng people v ow and wh ole transpo nimed at loo outes in tar Ride service	vith <u>en</u> rt. ng stay ndem with		
MM14	Table 6.1		<u>contribute to</u>	owards	<i>ing through t</i> <i>s wider objec</i> to reflect am	ctives for su	ustainable t	transport ai	nd air quality	<u>/</u> .	liadie and d	aeliverable	<u>to</u>	To reflect Inspect	tor's
			H1(11) H1(29) H1(30) H1(42) H1(53) RMX1(4)	Spr Nev Wes Tan Bou	ringfield, Roy w Line Learn est of Eclipse, nyard Farm, ughton Lane, rmer Syngen	/al Enginee ing, Bough , Maidstone Old Ashforc , Boughton	ers Road an t on Lane, L e d Road, Ler Monchelse	nd Mill Lane, Loose nham Sa and Loose	Maidstone		500 692 220 35 35 50 155 145 75 200			Interim Findings MBC Modification	and
MM15	Policy H1 Housing Allocations	PC/137	(27) (31), (3 (58), (59), (" <u>Utility Infra</u>	ge whio 34), (3 (60), (6 <u>astructu</u>	criterion for s ich forms par 36), (37), (38 (65) and RMX (65) and RMX (65) and read (65) and read (65) and read (65) and read (75) and read (rt of this sc 8), (40), (4 K1 (4): <u>nection is pr</u>	chedule): H 41), (43), (4 <u>rovided to t</u>	11 (1), (2), (44), (45), (<u>the local se</u>	(3), (4), (5), 46), (47), (4	, (6), (7), (48), (49), ((8), (9), (1 (50), (52),	0), (11), (1 (53), (54)	l7), (21), , (56), (57),	Changes to polici reflect updated assessment of infrastructure requirements, an ensure the Local is positively prep and effective.	nd to Plan
MM16	Policy H1 Housing Allocations	PC/71	<u>required to u</u> minerals res	MX1(4) <u>Ainerals</u> <u>underta</u> source. D) and a	e), EMP1 (1), <u>Is Safeguardi,</u> take a minera <u>e. The minera</u> any supplem	EMP1(4); I ing Areas as als assessm als assessm	Insert Addi <u>s shown on</u> ment to ass ment will cor	itional criter <u>n the policie</u> sess the vial mply with P	ion to read: <u>s map and th</u> pility and pra plicy DM7 of	" <u>Minerals</u> herefore de acticability the Kent I	<u>Safeguar</u> evelopmen of prior ex Minerals an	<u>ding – This</u> <u>t proposals</u> traction of d Waste Lo	<u>site falls</u> will be the ocal Plan	Changes to polici reflect consistence with national/cou policy and to imp the effectiveness these policies.	cy unty prove

MM17	Policy	PC/22;	Delete Policy H1(2) criterion 14
	H1(2) East of Hermitage Lane		"14. Maintenance of the open character between Allington in Maidstone Borough and the Medway Gap settlem Tonbridge and Malling Borough."
MM18	Policy H1(5) Langley Park, Sutton Road, Boughton Monchelse a	PC/24;	Amend Policy H1(5) criterion 6 to read; "A separate <u>bus</u> , cycle and pedestrian access will be provided to site H South of Sutton Road subject to agreement with the Highways Authority and Borough Council."
MM19	Policy H1(8) West of Church Road, Otham	PC/133	 Amend Policy H1 (8) as follows: Policy H1 (8) – West of Church Road, Otham West of Church Road, as shown on the policies map, is allocated for development of approximately 440 dwelli average density of 35 dwellings per hectare. In addition to the requirements of policy H1, planning permission granted if the following criteria are met. Design and layout The tree line along the western boundary of the site will be enhanced, to protect the amenity and privacy o residents living in Chapman Avenue. An undeveloped section of land will be retained along the western boundary of the site, to protect the ameriprivacy of residents living in Chapman Avenue. An undeveloped section of land will be retained along the eastern edge of the site in order to protect the set St Nicholas Church and maintain clear views of the Church from Church Road. The Church Road frontage will be built at a lower density from the remainder of the site, to maintain and reexisting open character of the arable fields on the eastern side of Church Road and to provide an open setting Nicholas Church. The hedge line along the east boundary of the site with Church Road shall be retained and strengthened wir required for access to the site. Retain in on-arable land to the north and east of St Nicholas Church, to protect its setting. Retain discrete section of land at the south east corner of the site to provide a 15 metres wide landscape be ancient woodland (bordering site at this location), to be planted as per the recommendations of a landscape be ancient woodland (bordering site at this location), to be planted as per the recommendations of a landscape be ancient woodland (bordering site at this location), to be planted as per the recommendations of a landscape be ancient woodland (bordering site at this location), to be planted as per the recommen

ients in	To ensure that the policy is justified.
H1(10)	Change to policy to reflect updated assessment of infrastructure requirements, and to ensure the Local Plan is positively prepared.
ngs at an 1 will be	To ensure that this policy is positively prepared and consistent with achieving sustainable development.
of	
nity and	
etting of	
eflect the 1 to St	
<u>here not</u>	
uffer to survey.	
e	
<u>vith policy</u> rds off-	
<u>stone to</u>	

			mitigate the impact of the development on primary school infrastructure.	
			Highways and transportation 12. Widening of Gore Court Road between the new road and White Horse Lane.	
			 Strategic highways and transportation 13. Bus prioritisation measures on the A274 Sutton Road from the Willington Street junction to the Wheatsheaf junction, together with bus infrastructure improvements. 14. Improvements to capacity at the junctions of Willington Street/Wallis Avenue and Sutton Road. 15. Package of measures to significantly relieve traffic congestion on Sutton Road and Willington Street. 16. Improvements to capacity at the A229/A274 Wheatsheaf junction. 17. Improvements to frequency and/or quality of bus services along A274 Sutton Road corridor. 	
MM20	Policy H1(11) Springfield , Royal Engineers Road and Mill Lane, Maidstone	PC/79; PC/80; PC/135;	Update Policy H1 (11) at first sentence to read: "Springfield, as shown on the policies map, is allocated for development of approximately 500 692 dwellings at an average density of around 132 180 dwellings per hectare." Update Policy H1 (11) at (1) to read: "A high density scheme will be developed reflecting that the site is in an edge of town centre location. The highest density development should be situated on the north eastern and south eastern parts of the site."	For consistency with housing land supply evidence. To ensure that this policy is positively prepared and consistent with achieving sustainable development.
			Additional criterion to be added: <u>Flood Risk</u> <u>Residential development should only occur outside flood zone 3 unless appropriate mitigation can be provided.</u>	Consistency with national policy.
MM21	Policy H1(23) North Street, Barming	PC/26;	Delete Policy H1(23) criterion 5 ^{••} 5. Provision of approximately 0.77ha of open space within the site, together with additional on/off-site provision and/or contributions towards off-site provision/improvements as required in accordance with policy DM22."	To ensure that the policy is deliverable and effective.
MM22	Policy H1(29) New Line Learning, Boughton Lane, Maidstone		Delete Policy H1(29). New Line Learning, Boughton Lane, Maidstone New Line Learning, as shown on the policies map, is allocated for development of approximately 220 dwellings at an average density of 35 dwellings per hectare. In addition to the requirements of policy H1, planning permission will be granted if the following criteria are met. Design and layout 1. The character of this development will be complementary to its semi-rural location at the edge of the urban area.	Allocation to be deleted to reflect Inspector's Interim Findings.
			 2. The existing hedgerow and trees on the southern boundary of the site will be retained and enhanced with structural landscaping where necessary, to provide screening from the open countryside. Access 3. Access will be taken from Boughton Lane only. 4. Pedestrian and cycle access will be made to footpath KB26 on the eastern boundary of the site. 	

			5. Pedestrian and cycle access will be made to footpath KM98 on the southern boundary of the site.	
			Ecology	
			6. Provision of a 15 metres wide landscape buffer along the western boundary of the site adjacent to the designated area of ancient woodland (Five Acre Wood), to be planted as per recommendations detailed in a landscape survey.	
			7. Subject to further evaluation of their value, trees subject to a (woodland) tree preservation order will be retained, as per advice from the Borough Council.	
			Air quality	
			8. Appropriate air quality mitigation measures to be agreed with the council will be implemented as part of the development.	
			Open space	
			9. Replacement sports facilities will be provided, as agreed by the Borough Council, before development of this site commences.	
			Strategic highways and transportation	
			10. Highway improvements at Boughton Lane and at the junction of Boughton	
			Lane and the A229 Loose Road.	
			Amend Local Plan Policies Map to reflect the deletion of the allocation.	
MM23	Policy H1 (30) (29) West of Eclipse	PC/136	Amend H1 (30) (29) as follows: Policy H1 (30) (29) – West of Eclipse, Sittingbourne Road, Maidstone West of Eclipse, as shown on the policies map, is allocated for development of approximately 35–50 dwellings at an average density of 35 dwellings per hectare. In addition to the requirements of policy H1, planning permission will be granted if the following criteria are met.	To ensure that this policy is positively prepared and consistent with achieving sustainable development.
MM24	Policy H1 (37)	PC/31; PC/32;	Amend Policy H1(37) (36) criterion 3 to read: 'Primary access will be taken from <u>Ulcombe Road</u> either Kings Road or Mill Bank.'	Change to policy to reflect updated assessment of
	<u>(36)</u> Ulcombe Rd &	PC/33;	Amend Policy H1 (37) (36) to add additional criterion under 'Access' to read: 'Emergency/pedestrian and cycle access will be taken from Kings Road.'	infrastructure and access requirements,
	Millbank, Headcorn		Amend site plan to include emergency/pedestrian and cycle access to be taken from Kings Road.	and to ensure the Local Plan is positively prepared
			Amend Policy H1(37) to add additional criterion under ' <u>Community Infrastructure</u> ' heading to read: ' <u>Sufficient land</u> shall be provided to allow expansion of Headcorn Primary School and transferred to the Local Education Authority (Kent County Council) for primary education use, the details of which will be agreed with the local education authority.'	and effective.
MM25	H1 (42)		Amend policy H1 (42) (41) as follows:	To ensure that this
	(<u>41)</u> Tanyard Farm, Old Ashford		Tanyard Farm, as shown on the policies map, is allocated for development of approximately $\frac{155}{145}$ dwellings at an average density of 30 dwellings per hectare. In addition to the requirements of policy H1, planning permission will be	policy is positively prepared and consistent with achieving sustainable

	Road, Lenham	granted if the following criteria are met.	development.
	Lennam	Amend Criterion 3 as follows:	
		The development proposals shall be designed to maintain existing vistas and views of the Lenham Cross from Old Ashford Road, through the site along PROW KH433.	
		The development proposals shall be designed so as to create a pronounced vista which would afford a clear view of the Lenham Cross from Old Ashford Rd. The axis of this vista shall be PROW KH433 and shall incorporate substantial public open space including an open drainage channel / swale.	
		Amend Policy H1 (42) (41) Criterion 5 as follows:	
		The development proposals are <u>shall be</u> designed to take into account the results of a landscape and visual impact assessment <u>which should be</u> undertaken in accordance with the principles of current guidance that particularly addresses the impact of development on the character and setting of the Kent Downs AONB.	
		Insert additional criterion:	
		Flood risk and drainage	
		<u>9. Development will be subject to the results of a detailed flood risk assessment and a sustainable surface water</u> drainage strategy that demonstrates that surface water run-off from the site will not lead to an increased risk of flooding off-site.	
		Insert additional criterion	
		<u>Open Space</u>	
		<u>10. Provision of 0.34 hectare of natural/semi-natural open space, otherwise known as the landscape vista, either side</u> of PROW KH433, in accordance with Policy OS1 (XX) together with additional on-off-site provision and/or contributions towards off-site provision/improvements as required in accordance with policy DM22.	
		Add the above open space allocation to Policy OS1.	
MM26	Policy	Delete Policy H1(53)	
	H1(53) Boughton Lane,	Boughton Lane, Boughton Monchelsea and Loose	Allocation to be deleted to reflect Inspector's Interim
	Boughton Monchelse a and	Boughton Lane, as shown on the policies map, is allocated for development-of approximately 75 dwellings at an average density of 28 dwellings per-hectare. In addition to the requirements of policy H1, planning permission-will be granted if the following criteria are met.	Findings
	Loose	Design and Layout	
		1.—Development will be restricted to the 2.7ha located to the south of Leonard Gould Way and to the rear of 'Slade House', 'Milldean', 'Grove Cottage', 'Cherry Lodge' and 'Pendale', Pickering Street.	
		2.— The remaining 7.1ha of land to the east and north east of the development site will be provided as public open space (in accordance with criterion 13) or will remain undeveloped.	

rr	
	3.—The retention and reinforcement where necessary of existing boundary hedgerows and tree belts.
	4.—The character of the development and its resultant density will reflect its role as a transition site on the edge of the urban area.
	 Development proposals will be of a high standard of design and sustainability incorporating the use of vernacular materials. Access
	6. -Access will be taken from Boughton Lane from the northern site boundary running southwards, to ensure the open space area is not unacceptably severed.
	7The provision of pedestrian and cycle access to PROW KM55 on the southern boundary of the site.
	Heritage Impact
	8. The development proposals are designed to take into account a detailed Heritage and Archaeological Impact Assessment that addresses the impact of the development on the setting of the adjacent Slade House.
	Landscape/Ecology
	9. The development proposals are designed to take into account the results of a landscape and visual impact assessment undertaken in accordance with the principles of current guidance.
	10. The development proposals are designed to take into account the results of a detailed arboricultural survey, tree constraints plan and tree retention/protection plans.
	11. The development proposals are designed to take into account the result of a phase 1 habitat survey and any species specific surveys that may as a result be recommended, together with any necessary mitigation/enhancement measures.
	Flood risk and drainage
	12. Development will be subject to the results of a detailed flood risk assessment and a sustainable surface water drainage strategy that demonstrates that surface water run-off from the site will not lead to an increased risk of flooding along the River Loose at The Quarries and downstream from The Quarries.
	Open space
	13. Provision of 1.49ha of natural/semi-natural open space in accordance with policy OS1(15) together with additional on/off-site provision and/or contributions towards off-site provision/improvements as required in accordance with
	policy DM22. Open space should be sited to maximise accessibility to new and existing residents.
	Strategic highways and transportation
	14. Highway improvements at Boughton Lane and at the junction of Boughton Lane and the A229 Loose Road.
	Amend Local Plan Policies Map to reflect the deletion of the allocation
MM27	[this MM number has not been used]
[unused]	

	Policy OS1 PC/134 Strategic open space allocations		Addition of new open space allocations:OS1 (18) OS1 (19)West of Church Road, Otham Tanyard Farm, Lenham1.40ha 0.34haNatural/semi-natural open space Natural/semi-natural open spaceDelete the following open space allocations:Delete the following open space allocations:Natural/semi-natural open space					
			OS1(14) OS1(15		Former Syngenta Wo Hampstead Lane, Yal Boughton Lane, Loos	ing	Natural/semi-natural open space Natural/semi-natural	As a consequence deleting housing allocations RMX1(4
			031(13		and Boughton Monchelsea	1.4911a	open space	and H1(53)
MM29	Policy H2 Broad	PC/78	Amend Table	9.1 Broad loo	cations for housing grov	th to read:		To ensure that the Local Plan is justifi
	Locations		Policy Reference		Area		Approximate Dwellings y	
			H2(1)		Maidst	ne town centre	<u>940</u> 700	and effective.
			H2(2)			Park Barracks	500 1,300	
			H2(3)		Lenhar		<u>1,000</u> 1,500	
MM30	Policy	PC/78	Amond Doligy					
	H2(1) Maidstone Town	FC/78	Policy H2(1)	-	d: broad location for ho	sing growth		To ensure that the Local Plan is justifi is positively prepar and effective.

			anticipated that the value of the lowest quality office stock, in terms of rents, will fall further making redevelopment for alternative uses increasingly viable. With a corresponding uplift in the market for town centre apartments, this trend could see the delivery of significant new housing in and around the town centre. The impact of the temporary permitted development entitlements for changes of use from office accommodation to residential use <u>have had a</u> <u>significant effect on the potential supply of residential units in the town centre. At 1 April 2016, a total of 665 dwellings</u> <u>had been consented through prior notification within the town centre during the first three years of its operation - with</u> <u>85% achieved through the conversion of poor quality office stock. There is substantial further poor quality office</u> <u>floorspace in the town centre from which to realise further residential opportunities, yielding approximately 350</u> <u>dwellings during the plan period. The Town Centre Study and recent interest from landowners also signal further</u> <u>potential opportunities within the town centre including at The Mall (400 dwellings) and the riverside west of the River</u> <u>Medway (190 dwellings)</u> through prior notification yet to be fully assessed, although a number of prior notifications have been submitted. In view of the market shifts needed, full delivery is unlikely to be realised until the end of the plan period . The town centre broad location has the potential to deliver in the order of <u>940</u> 700 additional homes.	
MM31	Policy H2(2) Invicta Park Barracks	PC/38; PC/71	Amend Para 9.4 to read: "The MoD keeps it property portfolio under regular review. <u>As part of the MoD review</u> (November 2016) Invicta Park Barracks will be released by 2027. The MoD has confirmed to the council that, in the longer term, there could be some prospect that the site may be declared surplus and so become available for alternative uses. In recognition of this potential and the clear need to plan positively for it, in the event that the site does become surplus the MoD requirements (again it is advised there are no immediate plans to vacate the site), the local plan identifies Invicta Park Barracks as a broad location which is unlikely to come forward for housing growth until the end of the local plan period (post 2026) . The site has the potential to deliver in the order of 1,300 new homes , of which a minimum 500 dwellings will be delivered within the plan period. The council is working with the MoD to encourage an earlier delivery of the site. Amend criterion 3 of Policy H2(2) to read "Ensuring requisite community facilities, which may include neighbourhood shopping and health and education facilities , <u>in addition to a new primary school</u> , are delivered <u>where proven</u> <u>necessary and</u> in conjunction with housing; "	Change to policy to ensure the Local Plan is positively prepared in respect of infrastructure requirements.
MM32	Policy H2(3), Lenham and supporting text	PC/39; PC/85	Amend Para 9.6 as follows: 9.6 Land adjacent to the east and west of Lenham's built form is considered suitable to accommodate additional housing in the region of <u>1,000_1500</u> dwellings in total <u>post April 2021</u> if required towards the latter end of the plan period (post 2026). The topography of this area is low lying and does not have the same landscape or infrastructure constraints as some other areas of the borough. However, it is accepted that a number of infrastructure improvements and mitigation measures (e.g. transport, highways, education, health, sporting facilities, <u>waste water treatment works improvements</u>) would be required to ensure that any future development is integrated into the existing fabric of the settlement and to ensure that Lenham remains a sustainable settlement. <u>Masterplanning of the area will be essential and housing site allocations and associated infrastructure requirements will be made through the Lenham Neighbourhood Plan and/or the Local Plan Review to be adopted by April 2021. Amend Policy H2(3) Lenham broad location for housing growth The rural service centre of Lenham is identified as a broad location in accordance with policies SP8 and H2 for up to approximately <u>1,000</u> 1,500 dwellings <u>post April 2021</u> towards the end of the local plan period (post 2026). <u>Master</u> planning of the area will be essential to achieve a binb quality design and layout landscape and ecological mitigation </u>	Change in approach for Lenham Rural Service Centre as a Broad Location (Policy SP8 and H2(3)), which is required to demonstrate the Local Plan has been positively prepared, is justified and effective.
			planning of the area will be essential to achieve a high quality design and layout, landscape and ecological mitigation, and appropriate provision of supporting physical, social and green infrastructure. Housing site allocations and associated infrastructure requirements will be made through the Lenham Neighbourhood Plan and/or the Local Plan Review. It is important that development of Lenham takes place in a manner that is well integrated with the existing communities of Lenham, so that they are seen as, and functional as, the village which they adjoin, rather than stand-	

alone communities. In order to ensure coordinated and planned approach, proposals for development within Lenham
which come forward prior to an agreed Neighbourhood Plan and/or the Local Plan Review being adopted will be
<u>refused.</u>
-If the council's housing land supply position requires this broad location, as illustrated on the inset plan, to come
forward before the local plan is reviewed, the following criteria must be met in addition to other policies of this local
plan:
Housing site allocations and associated infrastructure requirements will be made through the Lenham Neighbourhood
Plan and/or the Local Plan Review which will illustrate how environmental, social, design and economic objectives of the site
the Local Plan will be met and to demonstrate the physical and functional integration of the site(s) within Lenham. The Neighbourhood Plan and/or Local Plan will incorporate and address the following principles:
Neighbournood Plan and/or Local Plan will incorporate and address the following principles.
1. Preparation and submission of a master plan for the site(s) prepared in conjunction with and for approval by the
which are relevant to attaining development guide development;
1. Make efficient use of land and provide a broad range or housing choice by size and tenure (including market and
affordable housing) and cater for people with special housing needs;
2. Submission of necessary ecological, arboricultural, and landscape and visual impact assessments with detailed
mitigation schemes where appropriate;
2. Outline measures to mitigate the traffic impacts from development on the strategic and local road networks;
2. Outline measures to mitigate the tranic impacts nom development on the strategic and local road networks,
3. Individual transport assessment for each development, to be submitted to and approved by the Borough Council in
consultation with Kent County Council, as the highway authority, demonstrating how proposed mitigation measures
address cumulative impacts of all the sites taken together;
3. Identify appropriate provision of, or contributions towards infrastructure improvements;
4. Provision of, or contributions towards infrastructure improvements that benefit public transport users, pedestrians
and cyclists in and around the village;
4. Incorporate primary school(s) and secondary school(s) if the scale of development justifies on-site, or if not,
contributions to provision off-site in order to meet the needs generated by the broad location;
provision of, or contributions towards, other community infrastructure (e.g. medical facilities, youth facilities) where
proven necessary ,
5. Ensure development is fully integrated with the surrounding village through shared community uses, and a
variety of transport modes including walking, cycling and public transport;
6. Provision of publicly accessible open space, including natural and semi-natural open space, as proven necessary,
6. Provide, commensurate with the scale of development, a network of open spaces and areen infrastructure for
amenity, play, sport and recreation, including allotments, local nature reserves woodlands, green spaces and
wildlife corridors. Such provision should respond positively to the wider area to ensure enhanced linkages and
networks;
7. Appropriate surface water and robust flood mitigation measures will be implemented where deemed necessary,
subject to a flood risk assessment, incorporating sustainable urban drainage systems;
wildlife corridors. Such provision should respond positively to the wider area to ensure enhanced linkages and networks;

			 Incorporate appropriate landscape treatment which ensures that developments can be satisfactorily assir into the surrounding area; A feasible solution shall be identified to provide wastewater treatment capacity so that water quality objectiv by the Environment Agency are not compromised, and the necessary wastewater treatment capacity can be de in parallel with the development; and
			 Protect and, where possible, enhance any features of biodiversity value on site or which are off-site but r be affected by the proposed development; Development proposals must demonstrate that the necessary sewerage infrastructure is either available, or delivered in parallel with the development.
			9. Incorporate an appropriate flood risk management strategy and measures for its implementation;
			10. Ensure adequate provision is made for enhanced and comprehensive sewerage infrastructure.
MM33	Policy RMX1(1) Newnham Park, Bearsted	PC/106; PC/107; Action 9.2; 9.3 PC/40; PC/41; PC/43; PC/43; PC/44; PC/45; PC/102; PC/103; PC/104; PC/105; PC/107; Action 9	13.6 Building heights will be restricted across the whole site to two storeys. Exceptionally there are two location within the site where modestly higher buildings may be achievable. The first of these lies towards the north of the immediately west of the stream and south of the KIMS phase 1 development where the site topography would be a building of up to 4 storeys to be achieved. The second location is at the entrance to the site where buildings of three storeys would be acceptable. Whilst the extant consent for the site (MA/13/1163) is less specific about the locations for 3/4 storey buildings, future proposals will be considered against the criteria in the policy. In all case buildings should be designed and sited to respond to the site's undulating topography and should avoid any sign site levelling in the creation of development platforms for example by the use of terracing. Development will be entirely excluded from the 'grassy knoll' area shown on the policies map.

iimilated i ves set elivered	
<u>might</u> r can be	
ons the site, l enable of up to <u>the</u> ases gnificant <u>be</u>	To ensure that the policy is sound; positively prepared, justified, effective and consistent with national policy.
vhich ude entral -in	
nue to ht)0m2) vicinity of 5 A and viability 5 d and viability equently, as cafés, 7 leisure	
<i>at the</i> be	

required to further ensure that impacts on the town and other centres can be controlled. The types of goods which
may need to be controlled include clothing, footwear, accessories, jewellery and watches. Subject to restrictions on
the type of goods sold, retail premises that have a unique and recognised "out of town" format, such as 'homeware'
offers, could be acceptable on the allocated site provided conflict with town centre uses would be unlikely. The height
and bulk of the retail units will need to be controlled in this sensitive landscape location and for this reason
conventional retail warehouse style buildings will not be acceptable. In order to assess the impact of proposals on the
town centre, a retail impact assessment will be required.
Amend Policy RMX1(1) as follows:
Policy RMX1(1)
Newnham Park, as shown on the policies map, is allocated for a medical campus of up to 100,000m2, a replacement
retail centre of up to 15,000m2 14,300sqm and a nature reserve. A development brief, to be approved by the council,
will detail the way in which medical facilities, retail redevelopment and the nature reserve, together with integral
landscaping and supporting infrastructure, are delivered in an integrated and coordinated manner.
Planning permission will be granted if the following criteria are met.
Design and layout
1. Phased provision of a maximum of 100,000m2 of specialist medical facilities set within an enhanced landscape
structure of which 25,000m2 will provide for associated offices and research and development.
2. Provision of a replacement garden centre and replacement retail premises of up to 14,300m2 gross retail floorspace
and additional provision of retail floorspace not exceeding 700m2 gross retail floorspace which is not to be used for the
sale of clothing, footwear, accessories, jewellery and watches. All replacement and additional The retail floorspace
shall be confined to the vicinity of the existing footprint of the current retail area as shown on the policies map. New
additional non-A1 floorspace will not be appropriate. The retail development should include the provision of a bus
interchange and a car park management plan.
3. Creation of a parkland woodland nature reserve of approximately 3 hectares on land to the south east of the site, as
shown on the policies map, and through a legal agreement transferred to a Trust secured through a legal agreement.
4. Construction of buildings of high quality design in a sustainable form that reflect the site's prime location as a
gateway to Maidstone.
5. Mitigation of the impact of development on the Kent Downs Area of Outstanding Natural Beauty and its setting
through:
i. The provision of new structural and internal landscaping to be phased in advance of development to accord with an
approved Landscape and Ecological management plan for the site;
ii. The retention and enhancement of existing planting. Where the loss of selected existing planting is unavoidable,
appropriate compensatory planting must be provided;
iii. The use of the topography in site layout plans to exclude development on the higher, more visually prominent parts
of the site; The absence of built development within the area shown on the policies map;
iv. The restriction of building heights across the whole site to a maximum of two storeys. Exceptionally a building of up
to 4 storeys could be accommodated on the land adjacent to the existing KIMS (phase 1) development to the
immediate west of the stream and buildings of up to 3 storeys could be accommodated at the <u>New Cut roundabout</u>
entrance to the site;
v. The use of low level lighting; and
vi. The use of green roofs where practical and avoidance of the use of light coloured or reflective materials

-6. Medical facilities on land to the west of the existing stream will be delivered in advance of medical facilities on land to the east of the stream.
7. The additional retail floorspace must be of an out of town format that is complementary to town centre uses and, by means of a sequential sites assessment, demonstrably require an out of town location. Large scale retail warehousing style buildings will not be acceptable in this sensitive landscape location.
8. Submission of a retail impact assessment which clearly demonstrates that the retail development has no significant adverse impact on town and local centres.
x. [criteria 7 & 8 combined] <u>For proposals which include retail floorspace additional to the existing 14,300sqm</u> , <u>submission of a sequential sites assessment and a retail impact assessment which demonstrate that the National</u> <u>Planning Policy Framework's sequential and impact tests are met. The retail impact assessment will clearly</u> demonstrate policiping beroughs
demonstrate no significant adverse impact on town, district and local centres including those in adjoining boroughs. Large scale retail warehousing style buildings will not be acceptable in this sensitive landscape location.
9. Provision of a landscape buffer of between 15m and 30m in width along the northern and eastern boundaries of the site in order to protect Ancient Woodland, with tracts of planting extending into the body of the development.
10. Provision of a landscaped buffer of a minimum 15m in width on both sides of the existing stream running north- south through the site (minimum 30m width in total), in order to enhance the amenity and biodiversity of this water body.
11. Submission of a full Landscape <u>and Visual Impact</u> Assessment to be approved by the council <u>which includes</u> assessment of the impact of the development on views to and from the Kent Downs AONB
Access 12. Vehicular access to the site from the New Cut roundabout, with bus and emergency access from the A249 Sittingbourne Road <u>if required.</u>
13. Enhanced pedestrian and cycle links to the residential areas of Grove Green, Vinters Park and Penenden Heath, and to Eclipse Business Park.
14. Submission of a Travel Plan, to include a car park travel plan, to be approved by the Borough Council.
Archaeology 15. Provision of a watching archaeological brief in order to protect any heritage assets found on-site.
Ecology 16. Submission of an ecology survey and detailed mitigation measures.
Highways and transportation 17. Submission of a full Transport Assessment to identify <u>those</u> off-site highway improvements <u>and sustainable</u> <u>transport measures necessary</u> to serve the development, to be secured in a phased manner by the provision of infrastructure or through contributions by means of a signed legal agreement <u>which is to be completed</u> prior to the commencement of development. <u>Development will contribute, as proven necessary through the Transport Assessment,</u> <u>to the following improvements;</u>
i. Capacity improvements and signalisation of Bearsted roundabout and capacity improvements at New Cut roundabout. Provision of a new signal pedestrian crossing and the provision of a combined foot/cycle way between these two roundabouts.

			ii. Traffic signalisation of the M20 J7 roundabout, widening of the coast bound off-slip and creation of a new signal controlled pedestrian route through the junction.	
			Capacity improvements at M2 J5 (located in Swale Borough).	
			iii. Upgrading of Bearsted Road to a dual carriageway between Bearsted roundabout and New Cut roundabout.	
			iv. Increased frequency of 333 / 334 route to provide a bus service with 15 minute intervals between the site and the town centre, potentially to include the provision of bus priority measures on New Cut Road to include traffic signals at the junction with the A20 Ashford Road.	
			v. Improved bus links to the site from the residential areas of Grove Green and Penenden Heath.	
			Insert Additional criterion to read: " <u>Minerals Safeguarding – This site falls within the Minerals Safeguarding Areas as</u> shown on the policies map and therefore development proposals will be required to undertake a minerals assessment	
			to assess the viability and practicability of prior extraction of the minerals resource. The minerals assessment will comply with Policy DM7 of the Kent Minerals and Waste Local Plan (2013-2030) and any supplementary planning guidance produced by the Minerals Planning Authority in respect of minerals safeguarding."	
MM34	Policy	Action	Amend paragraph 13.12 as follows;	To ensure consistency
	RMX1(2) Maidstone East and Royal Mail Sorting Office and	8.9	13.12 <u>Office uses will be an important component of the mix of uses on the site.</u> The site is in a highly sustainable <u>location adjacent to Maidstone East station which will benefit from improved services to London in 2018 and with good access to Junction 6 of M20.</u> Housing is <u>also</u> seen as an important supporting use on this site. Residential development could be delivered in separate blocks either to the west of the site or possibly south of the railway line Fronting Brenchley Gardens, or on upper floors above the retail development.	with national policy and to ensure the plan is positively prepared to meet identified needs.
	paragraph 13.12		Amend Policy RMX1(2) as follows;	
			Maidstone East and former Royal Mail Sorting Office, as shown on the policies map, is allocated for development for up to 10,000m2 comparison and convenience retail, <u>4,000sqm of offices (B1a)</u> and approximately 210 dwellings. In addition to the requirements of policy H1, planning permission will be granted if the following criteria are met.	
			1 The provision of up to 10,000sqm of comparison and convenience shopping floorspace <u>, 4,000sqm of offices (B1a)</u> and some 210 dwellings. <u>The submission of a retail impact assessment is required which demonstrates that the</u> <u>National Planning Policy Framework's impact test is met.</u>	
MM35	Policy RMX1(3) King Street and paragraph 13.16	Action 9.10	Amend paragraph 13.16 as follows; 13.16 The King Street multi storey car park site has recently been cleared and is being used as a surface level car park for the short term. Together with the adjacent AMF Bowling site which has recently been demolished, this area offers a significant redevelopment opportunity close to the heart of the town centre to deliver a mix of ground floor retail and residential uses. This area could be brought forward in conjunction with the wider redevelopment of The Mall proposed for the longer term. This would enable a comprehensive approach to development on both sides of King Street at this gateway location to the town centre. Amend criterion 1 of Policy RMX1(3) as follows;	To ensure consistency with national policy and to ensure the plan is positively prepared to meet identified needs.
			1 The provision of up to 1,400sqm of comparison and/or convenience shopping floorspace at ground floor level and up to 53 dwellings. <u>The submission of a retail impact assessment is required which demonstrates that the National Planning Policy Framework's impact test is met.</u>	

MM36	Policy RMX1(4)	Action 10.1	Amend paragraph 13.17, include a new sub-section after paragraph 13.17 and amend Policy RMX1(4) to read as follows;	To ensure that the policy is justified
	Syngenta		Former Syngenta Works, Hampstead Lane, Yalding	through proportionate evidence and
			13.17 The Former Syngenta Works site near Yalding <i>is a large, flat brownfield site (19.5 ha) about one kilometre to</i> <u>the west of Yalding village and adjacent to Yalding Railway Station</u> . <u>The site</u> was previously used for agro-chemicals production and is now vacant <u>was decommissioned in 2002/2003</u> . The site has been cleared of buildings, apart from an office building at the site entrance, and the land has been remediated to address the contamination resulting from its previous use. Securing a significant proportion of employment uses on this site alongside housing will have important sustainability benefits. Comprehensive measures to address flood risk will be required in association with development. <u>Immediately to the east of the site is a canalised section of the River Medway. The whole site lies</u> <u>within Flood Zone 3a.</u>	consistent with national policy.
			13.xx The aim of the Sequential Test method set out in the NPPF is to steer new development to areas with the lowest probability of flooding. If, following application of the Sequential Test, it is not possible for the development to be located in areas with a lower probability of flooding, the Exception Test can be applied. Crucial to any redevelopment of this brownfield site is the identification of a comprehensive scheme of flood mitigation which addresses the identified flood risk. Subject to such a scheme being achievable, the site is potentially suitable for , employment, leisure, commuter car parking and open space uses.	
			Policy RMX1(4) Former Syngenta Works, as shown on the policies map, is allocated for development of approximately 8,600m ² of employment floorspace and approximately 200 dwellings. In addition to the requirements of policy H1, planning permission will be granted if the following criteria are met.	
			The Council will support the re-development of the brownfield Former Syngenta Works Site, as shown on the policies map, provided that a comprehensive scheme of flood mitigation which addresses the identified flood risk will be delivered in association with the development. A comprehensive Flood Risk Assessment which has been undertaken to a methodology agreed by the Environment Agency will be required. The FRA must identify measures to address safe site egress and access and measures to address the flood risk. Contributions may be required for measures to reduce flood risk to dwellings in Yalding.	
			Subject to the findings of the FRA, potential suitable uses for the site could include, employment (B classes), leisure, commuter car parking and open space.	
			Planning permission will be granted if the following criteria are met;	
			 Design and Layout Provision of at least 8,600m² of employment floorspace located in the western part of the site closest to the railway line and the retention or re-provision of the office building fronting Hampstead Lane. The height of new employment buildings should not exceed that of the existing office building. Subject to the flood risk assessment, residential development of some 200 dwellings to be located on the eastern portion of the site. Within the site boundary, an area of land to the south (13ha) is to be retained as a nature conservation area. 2. <u>2.</u> The significant landscape belt which lies to the south of the development area is retained, maintained and enhanced to provide a clear boundary to the developed parts of the site, to act as a buffer to the Local Wildlife site and to screen views from the attractive countryside to the south and from properties in Parsonage Farm Road. 	
			6. <u>3.</u> The retention, maintenance and enhancement of the landscape belts along the western boundary of the site, on both sites of the railway line, and along the eastern boundary adjacent to the canalised section of the river, to screen and soften the appearance of the development.	

			Access
			7. <u>4. Access will be taken from Hampstead Lane only</u>
			8. Development should secure public rights of way improvements, including providing an alternative to the grade' pedestrian footpath crossing the railway.
			grade pedeschan toolpath crossing the raiway.
			Ecology
			9. 5. The site lies adjacent to the Hale Ponds and Pastures Local Wildlife site. A survey which assesses the
			ecological potential must be submitted. The <u>D</u> evelopment proposals must provide for the delivery of app
			habitat creation and enhancement measures in response to the survey findings including the creation ar
			enhancement of wildlife corridors, and, if required, mitigation measures.
			Flooding and water quality Site Drainage
			10.6. The submission of a comprehensive flood risk assessment which has been undertaken to a methodolo
			agreed by the Environment Agency. The FRA must demonstrate measures to address egress and access
			measures to reduce local flood risk. Contributions may be requested for measures to reduce flood risk to dwellings in Yalding.
			11.7. Measures are secured to ensure adequate site drainage, including through the implementation of sust
			drainage measures.
			Land contamination
			12.8. Demonstration that contamination of the site resulting from its previous use has been remediated to
			satisfaction of the local authority and the Environment Agency.
			Open Space
			13. Provision of 4.4 of natural/semi natural open space in accordance with policy OS1(14) together with add
			on/off-site provision and/or contributions towards off-site provision/improvements as required in accord
			with policy DM22 Open Space should be sites to maximise accessibility to new and existing residents.
			Highways and transportation
			14.Safety improvements to the level crossing at Hampstead Lane, Yalding
			15. Provision of a right turn on Hamstead Lane at its junction with Maidstone Road.
			16.Submission of a comprehensive transport assessment and travel plan to set out how opportunities for
			sustainable transport will be maximised including, if necessary, delivery of improvements to public trans
			pedestrian connections to Yalding.
			17.Public rights of way improvements, including providing an alternative to the 'at grade' pedestrian footpa
			crossing the railway.
			<u>9. Development will contribute, as proven necessary through a Transport Assessment, to requisite</u> improvements to the highway network
			<u>Improvements to the mynway network</u>
			Insert Additional criterion to read: "Minerals Safeguarding – This site falls within the Minerals Safeguarding A
			shown on the policies map and therefore development proposals will be required to undertake a minerals asse
			to assess the viability and practicability of prior extraction of the minerals resource. The minerals assessment
			comply with Policy DM7 of the Kent Minerals and Waste Local Plan (2013-2030) and any supplementary planni
			guidance produced by the Minerals Planning Authority in respect of minerals safeguarding."
			Delete OS1(14) Former Syngenta Works, Hampstead Lane, Yalding from Policy OS1 and the Local Plan Policies
MM37	New Policy	Action	Delete paragraph 5.24 from the Local Plan and include a new sub-section after paragraph 13.17 (Policy RMX1
	RMX1(5) Baltic	9.11	and mixed use allocations) and a new policy RMX1(5) to read as follows;
	Baltic Wharf		Powerhub Building and Baltic Wharf, St Peters Street, Maidstone
	supporting		rowennus bunung and balle whan, Strelers Street, Malustone

Changes required to ensure that the Local Plan is positively prepared and justified, and to

text	13.xx The Powerhub building is a prominent and substantial Grade II listed building fronting the west bank of the River	provide a positive
	Medway and situated within the wider Baltic Wharf site. The site includes the more modern warehouse style buildings	strategy for heritag
	to the south of the listed building in which 2,596sqm of floorspace can be lawfully occupied for A1 retail use. Also	assets to ensure
	forming part of the wider site is Raglan House which faces St Peters Street and the car park to the north of the railway	consistency with
	bridge. The Baltic Wharf building, the warehouses to the south and Raglan House all lie within the town centre	national policy.
	boundary whilst the car park to the north of the railway bridge is outside the boundary. For retail purposes specifically,	
	the site is 'out of centre'.	
	13.xx The Powerhub building itself is currently underused and is in need of restoration and its future would be best	
	secured by bringing it into active use. Planning permission has been granted for a large foodstore and other ancillary	
	uses (offices, restaurant and café and assembly and leisure uses) on the site comprising the Baltic Wharf building, the	
	warehouses to the south, Raglan House and the car park to the north of the railway bridge (MA/13/0297). Should the	
	consented scheme not come forward, the council will consider positively alternative proposals using the criteria in	
	Policy RMX1(5). The site is considered suitable for a variety of uses namely housing, offices, leisure uses, cafes and	
	restaurants and, subject to impact and sequential tests being met, additional retail use.	
	Policy RMX1(5)	
	The Baltic Wharf site, as shown on the policies map, is suitable for a mix of uses comprising housing, offices (B1a	
	and/or A2), leisure uses (D2), cafes and restaurants (A3) and retail (A1). Planning permission will be granted if the	
	following criteria are met.	
	Design and layout	
	1. The proposal conserves and, where possible, enhances the heritage significance of the listed Powerhub building and	
	its setting and secures the building's restoration.	
	2. The proposal achieves the comprehensive development of the whole site and avoids piecemeal development which	
	would undermine the achievement of the restoration of the listed building	
	3. The proposal is designed to enhance the site's contribution to the townscape as seen from public vantage points, in	
	particular from the banks of the River Medway.	
	<u>Uses</u>	
	4. For retail (A1) floorspace additional to the 2,596sqm which is lawful, submission of a sequential sites assessment	
	and a retail impact assessment which demonstrate that the National Planning Policy Framework's sequential and	
	impact tests are met	
	4	
	Access	
	5. The provision of a level riverside footpath for use by the public extending from the site's southern boundary with	
	Scotney Gardens to connect at its boundary with Waterside Gate to the north	
	6. Submission of an employees' Travel Plan to be implemented in conjunction with the development.	
	<u>Flooding</u>	
	7. Submission of a Flood Risk Assessment for the development undertaken to a methodology agreed with the	
	Environment Agency and the delivery of resultant flood mitigation measures.	
	8. Submission of a surface water drainage strategy for the development based on sustainable drainage principles.	
	Noise	
	<i>9. Submission of a noise assessment and the delivery of resultant noise attenuation measures</i>	
	2. Cashier of a noise assessment and the dentery of resultant holse attendation medsates	
	<u>Air quality</u>	
	10. The submission of an air quality assessment and emission reductions plan and the delivery of resultant mitigation	

			<u>measures</u> .	
			Land contamination 11. The submission of a land contamination assessment and the delivery of resultant mitigation measures Highways and transportation 12. Development will contribute, as proven necessary through a Transport Assessment, to requisite improvements to the highway network, to include the following; i. Improvements at the junction of Buckland Hill with London Road ii. Improvements to the capacity of the eastbound carriageway of the Bridges Gyratory in the event that the current improvement scheme does not provide sufficient capacity to meet the needs of the development 13. For proposals which include additional retail floorspace, measures to secure improved pedestrian, cycle and public transport links to ensure that the site is accessible and well connected to the primary shopping area.	
мм38	Policy EMP(1) <u>RMX1(6)</u> Mote Road Maidstone	PC/91; PC/94 and PC/92; PC/93; Action 8.2	[additional supporting text] : 13.a This site comprises a 0.4ha site which lies within a wider parcel of land bounded by Romney Place, Lower Stone Street and Mote Road/Wat Tyler Way. The site is currently used for surface level car parking for nearby business uses and redevelopment represents an opportunity to make better use of this site. As it is located within the town centre, it is potentially suitable for a mix of uses including offices, residential and leisure uses.	To ensure the poli is effective and deliverable whilst seeking to meet identified needs
			 13.b The site has the potential to contribute to the identified need for additional office floorspace (24,600sqm by 2031). This is only likely to be achieved if the scheme includes other, higher value uses, most specifically residential. The site is therefore allocated for residential-led mixed use development which will include a significant component of office floorspace. 13.c Development of the site will need to bring townscape improvements to this part of the town centre, including by establishing an improved frontage to Wat Tyler Way. The scale, siting and design of the development will have particular regard to the setting of the Grade II listed Romney Terrace to the north of the site. 	
			13.d The policy does not prescribe amounts of floorspace of different uses as the overall development capacity of the site will be highly dependent on the specific scheme which comes forward. The evidence supporting the Local Plan highlights that the expected demand for office floorspace will predominantly be from small businesses who will seek to occupy small office units, often within multi-tenant managed 'workspaces'. This type of provision operates on a different financial model than a traditional single occupier office, generating different financial returns and, potentially, having different build costs. The viability assessment accompanying an application should test the impacts of different forms of development and management of the office space on the development viability to demonstrate how the provision of office floorspace has been maximised. In respect of residential capacity, Policy DM12 sets out the density range acceptable on a town centre site.	
			 Policy EMP1 (1) <u>RMX1(6)</u> Mote Road, Maidstone Mote Road, as shown on the policies map, is allocated for <u>residential-led mixed use development to include a minimum</u> of 2,000sqm of office floorspace (B1a). redevelopment of up to 8,000 sqm office floorspace (B1 use class). <u>Leisure</u> uses (D2) would also be appropriate as part of the mix of uses on this site. Planning permission will be granted if the following criteria are met. 	

		 Design and layout Where possible development should be sited to create frontage Place. The development preserves the setting of the listed properties Development does not exceed 9 storeys in height. Uses The development should deliver a minimum of 2,000sqm of off amount of office floorspace should be accompanied by a viability of management approaches and their impact on viability. It should cused and demonstrate that the amount of office floorspace is the development. Noise The submission of a noise assessment and the delivery of appr development. Discouncil will be implemented as part of the development. 	in Romney Place. <u>Fice floorspace. Any scheme which includes a lesser</u> <u>assessment that considers alternative delivery and</u> <u>clearly set out the sales and build costs assumptions</u> <u>maximum which could be provided as part of a viable</u> ropriate noise attenuation measures as part of the	
MM39	Policy EMP1(<u>54</u>) Woodcut Farm, Ashford Road, Bearsted Supportin g text	Land contamination6. The submission of a land contamination report and appropriate development commencing.CtionAmend supporting text to Policy EMP1(54) as follows:515.2 There is a unique opportunity in the borough to provide a pr is well connected to the motorway network and that can provide f <i>Farm site will meet the 'qualitative' need for a new, well serviced</i> borough which can meet the anticipated demand for new offices, industrial and manufacturing space built for specific end users and overcome this 'qualitative' gap in the borough's existing portfolio the range of sites available to new and expanding businesses in the key priority for the Woodcut Farm site is the delivery of new office site will provide at least 10,000sqm of B1a/b floorspace, thereby for 24,600sqm of this type of floorspace by the end of the Plan per for a mix of business uses comprising industrial, offices and distri sought, such as that required by company headquarters for examt centre. As the viability of office development may be challenging specifically for B1a/b uses, and for no other purpose, pending the Plan period. This approach will help ensure that the site delivers at what is required, rather than a logistics park or conventional indu uses are nonetheless appropriate as part of the mix of uses on th allocation will help deliver the quantative need for the 7,965sqm of the borough by 2031.	restigious business park at Junction 8 of the M20 that for a range of job needs up to 2031. <u>The Woodcut</u> <u>and well connected mixed use business park in the</u> <u>small business orientated space, stand-alone</u> <u>d smaller scale distribution businesses.</u> This <u>site</u> will <u>of employment sites and will thereby</u> help to diversify <u>he borough to help accommodate future demand</u> . <u>The</u> <u>e/research & development floorspace (B1a/b). The</u> <u>contributing significantly towards the evidenced need</u> <u>eriod.</u> Land at Woodcut Farm is allocated to provide <u>bution/logistics</u> . High quality office development is <u>ople</u> , providing complementary provision to the town <u>in the shorter term, land will be safeguarded</u> <u>eviability position improving in the later part of the</u> <u>a genuine mixed B class use business park, which is</u> <u>estrial estate</u> . <u>Industrial (B2) and distribution (B8)</u> <u>e site and, in addition to the office requirement, the</u>	To ensure the policy is positively prepared, effective and deliverable whilst seeking to meet identified needs.

15.9 The flatter area of the site, to the east of the stream, is better able to accommodate larger footprint buildings up to 10,000sqm <u>5,000sqm</u> with heights restricted to a maximum of 12m. To the west of the stream the land rises and is suited to smaller footprint buildings <u>of up to 2,500sqm and</u> up to 8m in height. The siting, scale and detailed design of development within this area must also have particular regard to the setting of Woodcut Farmhouse (Grade II listed). <u>On the highest part of the site, as shown on the policies map, to the east of the Woodcut Farm complex, building footprints will be limited to 500sqm</u> .
Policy EMP1(5 4) Woodcut Farm, Ashford Road, Bearsted:
Woodcut Farm, as shown on the policies map, is allocated for development for up to 49,000m2 mixed employment floorspace (B1c; B2; B1a; <u>B1b</u> ; B8). <u>The site will deliver a genuine mix of B class uses in terms of type and range.</u> <u>Office type uses (B1a & b) will be a vital component of this mix and the site will provide at least 10,000sqm of B1a</u> <u>/B1b floorspace as an absolute minimum</u> . In the event of a demand arising, an element of hi tech and/or research and development (B1(b)) would be appropriate as part of the overall mix of B class uses on the site. The <u>mixed use</u> employment, landscaping and infrastructure elements will be delivered in an integrated and co-ordinated manner that respect the site's visual and physical relationship with the Kent Downs AONB. Planning permission will be granted if the following criteria are met.
Design & layout 1. The proposals create a spacious parkland setting for development through the addition of substantial internal landscaping which <u>will be sympathetic to the site's countryside context and which</u> will help to break up the visual appearance of the development <u>including parking areas</u> in particular in views from the AONB <u>including through the use</u> <u>of substantial tracts of planting extending into the body of the development to achieve clear visual separation</u> <u>between individual buildings and between parking areas</u> ; buildings will cover not more than 40% of the developed site area.
2. The development proposals will respect the topography of the site by minimising the need for site excavation.
3. Landscape buffers of at least 15m in width are established along the site's boundaries, to M20 and to Musket Lane, which will also to help secure the setting to Woodcut Farmhouse (Grade II listed) and the amenity of residential properties at Chestnuts and White Heath. Development will have a landscaped frontage to A20.
3. Landscape buffers of at least 35m in depth are established along the site's boundary to the M20 including a new native woodland shaw, at least 15m to Musket Lane, at least 25m to the A20 including a planted bund, and at least 30m along the western boundary, which will also to help secure the setting to Woodcut Farmhouse (Grade II listed) and the amenity of residential properties at Chestnuts and White Heath. Tracts of structural landscaping will extend into development areas of at least 15m in width.
4. An area of 9ha to the north and north west of Woodcut Farm is secured as an undeveloped landscape area in the form of open woodland including the addition of a landscape buffer of at least 30m along the eastern boundary. Future management of this area will be secured by means of legal agreement and maintained in perpetuity.
5. Larger footprint buildings <u>will be</u> are accommodated in the field to the east of the stream up to a maximum unit size of 10,000sqm <u>5,000sqm</u> with building ridge heights not to exceed 12m. Units should be orientated end-on to predominant views to and from the AONB.
6. Development on the field to the west of the stream comprises smaller <u>units of up to 2,500sqm footprint</u> with g. <u>G</u> raded building heights that <u>will</u> take account of the site's topography with building ridge heights not to exceed 8m. <u>On the highest part of the site to the east of the Woodcut Farm complex at and above the 55m contour line as shown</u> <u>on the policies map, building footprints will be limited to 500sqm</u> . The siting, scale and detailed design of development

must have regard to the preservation of Woodcut Farmhouse (Grade II) and its setting.
[additional criterion] X. The development proposals are designed to limit their visual impact including through the use of curved roofs on buildings, non-reflective materials, sensitive colouring, green roofs and walls on smaller footprint buildings (500sqm and below), and sensitive lighting proposals. Buildings should include active frontage elements incorporating glazing, and address both the A20 and M20.
[additional criterion]
Y. To the east of the stream, land to accommodate a minimum of 7,500sqm of floorspace within Use Classes B1(a) and B1(b) will be provided. Land sufficient for at least 5,000sqm of this floorspace will be provided with vehicular access and all necessary services including drainage and electrical power supply to the boundary of the plot/s prior to the first occupation of any units falling within Use Classes B1(c), B2 or B8. The land which is provided for the minimum of 7,500sqm of B1(a) and B1(b) will be safeguarded from any other uses until April 2026 or until otherwise allocated through a Local Plan Review.
[additional criterion]
Z. To the west of the stream, land to accommodate a minimum of 2,500sqm of floorspace within Use Classes B1(a) and B1(b) will be provided. This land will be safeguarded from any other uses until April 2026 or until otherwise allocated through a Local Plan Review.
Landscape and ecology 7. The development proposals are designed to take into account the results of a landscape and visual impact assessment (LVIA) undertaken in accordance with the principles of current guidance. The assessment will specifically address the impact of development on views to and from the Kent Downs AONB escarpment. This will include environmental enhancements of the wider landscape beyond the allocation boundaries through financial contributions using the mechanism of a S106 agreement.
8. The development proposals are designed to take account of the results of a phase 1 habitat survey and any species specific surveys that may as a result be necessary, together with any necessary mitigation and significant enhancement measures.
Archaeology 9. The proposals are designed to take account of the archaeological interest on the site as revealed through appropriate survey.
Access 10. Vehicular access to the site will be from A20 Ashford Road.
Highways and transportation 11. Improvements to capacity at the A20/Willington Street junction.
12. Package of measures to provide bus stops, pedestrian refuges and improvements to the footway on the northern side of the A20 Ashford Road.
 13. Development will contribute, as proven necessary through a Transport Assessment, to improvements at the following junctions: i. the M20 Junction 8 (including the west-bound on-slip and merge); ii. the A20 Ashford Rd/M20 link road roundabout;

		 iii. the A20 Ashford Rd/Penford Hill junction; iv. the A20 Ashford Rd/Eyhorne Street/Great Danes Hotel access; and v. the Willington Street/A20 Ashford Rd junction. 14. Development will deliver a significant package of sustainable transport measures to secure access to the site by a range of sustainable modes, including the provision of a subsidised bus route, and must be supported by the implementation of a Travel Plan. 	
		<u>Minerals safeguarding</u> <u>15. This site falls within the Minerals Safeguarding Areas as shown on the policies map and therefore development</u> <u>proposals will be required to undertake a minerals assessment to assess the viability and practicability of prior</u> <u>extraction of the minerals resource. The minerals assessment will comply with Policy DM7 of the Kent Minerals and</u> <u>Waste Local Plan (2013-2030) and any supplementary planning guidance produced by the Minerals Planning Authority</u> <u>in respect of minerals safeguarding.</u> "	
MM40	Policy PC/: DM3 Historic and Natural Environme nt supporting text	 Amend Policy DM3 as follows: Policy DM3 Natural Environment (paragraph numbering to be added when plan fully restructured to reflect other changes) 17.11 Maidstone's historic and natural environment is a fundamental part of the borough's economic wealth and social wellbeing, the benefits of which are far-reaching. It is essential to ensure these historic and natural assets bases remain robust and viable. 17.12 Historic environment Maidstone has been shaped and influenced by a long past history, the legacy of which is a strong and rich cultural heritage. The Archbishop's Palace and Leeds Castle are two high profile heritage assets but the borough also abounds with many other historical buildings. These heritage assets contribute to the strong sonse of place which exists across the borough. However, this rich historical resource is very vulnerable to damage and loss. The local plan allows some flexibility for the re use and conversion of historic assets but care must be taken to ensure this does not lead to unacceptable adverse impacts. Small scale changes over time, especially the standardisation of building materials and practices can crode the special character and appearance of place, and the setting of historic features such as listed buildings and scheduled monuments, which can be crucial in maintaining historic integrity. 17.13. The local plan will ensure the qualifies and local distinctiveness of the historic enterned buildings and conservation Areas from inappropriate development. The local plan will seek to encourage a greater understanding of designated and non designated heritage assets and their values through partership working with communities, developers and asset managers. The council will encourage mutually beneficial and sustainable proposals to conserve and enhance heritage assets for future generations whilst acknowledging the social and economic challenges faced by land owners and managers. 17.14 All development pr	To ensure the policy is positively prepared, justified, effective and consistent with national policy.

local authorities, including Kent County Council, to ensure potential linkages at all scales and across administrative
boundaries are recognised in the development of specific proposals. Developers will also be expected to provide details of how the green and blue infrastructure elements of their proposal, including publicly accessible open spaces, sites managed for their biodiversity, <u>or</u> geodiversity or heritage interest , will be managed and maintained over the long-
term.
Policy DM3 <u>Historic and n</u> Aural environment
 To enable Maidstone borough to retain a high quality of living and to be able to respond to the effects of climate change, developers will ensure that new development protects and enhances the historic and natural environment, where appropriate, by incorporating measures where appropriate to: Protect positive historic and landscape character, heritage assets and their settings, areas of Ancient Woodland, veteran trees, trees with significant amenity value, important hedgerows, features of biological or geological interest,
and the existing public rights of way network from inappropriate development and ensure that these assets do not suffer any avoid significant adverse impacts as a result of development; ii. Avoid damage to and inappropriate development considered likely to have significant <u>direct or indirect</u> adverse effects on:
 a. Cultural heritage assets protected by international, national or local designation and other non-designated heritage assets recognised for their archaeological, architectural or historic significance, or their settings; b. <u>a.</u> Internationally, nationally and locally designated sites of importance for biodiversity; and e. b. Local Biodiversity Action Plan priority habitats.
iii. Control pollution to protect ground and surface waters where necessary and mitigate against the deterioration of water bodies and adverse impacts on Groundwater Source Protection Zones, and/or incorporate measures to improve the ecological status of water bodies as appropriate; iv. Enhance, extend and connect designated sites of importance for biodiversity, priority habitats and fragmented
Ancient Woodland; support opportunities for the creation of new Biodiversity Action Plan priority habitats; create, enhance, restore and connect other habitats, including links to habitats outside Maidstone Borough, where opportunities arise;
 v. Provide for the long term maintenance and management of all heritage and natural assets, including landscape character, associated with the development; vi. Mitigate for and adapt to the effects of climate change; and
vii. Positively contribute to the improvement of accessibility of natural green space within walking distance of housing, employment, health and education facilities and to the creation of a wider network of new links between green and blue spaces including links to the Public Rights of Way network.
2. Protect and enhance the character, distinctiveness, diversity and quality of Maidstone's landscape and townscape by the careful, sensitive management and design of development.
 Where appropriate, development proposals will be expected to appraise the value of the borough's historic and natural environment through the provision of the following: An ecological evaluation of development sites and any additional land put forward for mitigation purposes to take full
account of the biodiversity present, including the potential for the retention and provision of native plant species; ii. Heritage and arboricultural assessments to take full account of any past or present heritage and natural assets connected with the development and associated sites; and iii. A landscape and visual impact assessment to take full account of the significance of, and potential effects of change
 on, the landscape as an environmental resource together with views and visual amenity. 4. Publicly accessible open space should be designed as part of the overall green and blue infrastructure and layout of a site, taking advantage of the potential for multiple benefits including enhanced play, wildlife, sustainable urban drainage, tree planting and landscape provision. The form and function of green infrastructure will reflect a site's characteristics, nature, location and existing or future deficits.

		 5. Development proposals will not be permitted where they lead to adverse impacts on natural and heritage assets for which mitigation measures or, as a last resort, compensation appropriate to the scale and nature of the impacts cannot be achieved. When significant harm cannot be avoided through consideration of alternative sites or adequate mitigation provided on-site within the immediate locality, compensatory measures will be achieved within the relevant Biodiversity Opportunity Area, or other location as agreed by the Local Planning Authority. 6. Development proposals will give weight to the protection of the following designated sites for biodiversity, as shown on the Policies Map, which will be equal to the significance of their biodiversity/geological status, their contribution to wider ecological networks and the protection/recovery of priority species as follows: i) For internationally designated sites (including candidate sites), the highest level of protection will apply. The council will ensure that plans and projects proceed only when in accordance with relevant Directives. Conventions and Regulations. When the proposed development will have an adverse effect on the integrity of a European site, planning permission will only be granted in exceptional circumstances, where there are no less ecologically damaging alternatives, there are imperative reasons of overriding public interest and damage can be fully compensated. ii) For nationally designated sites (including candidate sites), development will only be permitted where it is not likely to have an adverse of the designated site or its interests (either individually or in combination with other developments), outpeet this site clearly outweigh both the impacts that it is likely to have on the features of the designated site that make it of national importance and any broader impacts on the national network of Sites of Special Scientific Interest. Where damage to a nationally designated site cannot be avoided or	
	Deliev	interest of the site. Compensation will be sought for loss or damage to locally designated sites. Account should be taken of the Landscape Character Guidelines SPD, the Green and Blue Infrastructure Strategy and the Kent Downs AONB Management Plan.	To opeuro the policy
MM41	Policy Action DM 4 <u>DM5</u> 11.1 Developm ent on Brownfield Land		To ensure the policy is positively prepared and justified.
		<u>no more sustainable alternatives.</u> <u>Residential gardens in urban and rural areas are excluded from the definition of a brownfield site.</u>	

MM42	Policy	(PC/110	Policy to be amended as follows:	To ensure the polic
	DM 5 <u>6</u> Air Quality	•) Action 11.2	17.36 The National Planning Policy Framework requires planning policies to sustain compliance with EU limit values or national objectives for pollutants and the cumulative impacts on air quality from individual sites in local areas. The council has a responsibility to work towards achieving these targets and does this through the Local Air Quality Management (LAQM) regime. Through this function the council has identified 6 areas currently exceeding EU guideline values <u>(exceedance areas)</u> and has an Air Quality Action Plan (AQAP) in place in order to identify measures aimed at reducing air pollution at these locations.	is consistent to national policy
			17.39 <u>The significance of any air quality impact arising from development can be affected by a number of factors,</u> including the scale, nature and location of development. For instance, a large housing development located outside of the AQMA may still have significant negative impacts on air quality within the AQMA, whereas a small scale residential extension within the AQMA may not have any perceptible impact on air quality. Similarly, a single additional dwelling may have a negative impact on an exceedance area whilst major development located elsewhere in the borough may not impact the AQMA itself, but may generate significant negative impacts in other locations. The council will review the <u>potential</u> significance of the air quality impacts from new proposals <u>taking account of these factors and</u> in line with national guidance.	
			17.40 <u>Where an Air Quality Impact Assessment (AQIA) is required, development proposals will be required to assess</u> <u>the existing air quality in the study areas, to predict the future air quality without the development in place and to</u> <u>predict the future air quality with the development, and mitigation, in place. As part of this process, the assessment</u> <u>should consider the potential cumulative impacts of development.</u> Evaluation of air quality impacts will take into account factors such as the number of people affected, the absolute levels and the predicted magnitude of the changes in pollutant concentrations, the scale and kind of the proposed mitigation. The evaluation will <u>AQIA should</u> also take	
			 into account how the impacts from the development relate to the principles <u>and measures</u> contained within the council's Air Quality Action Plan and other relevant strategic guidance documents. <u>Where the need for mitigation</u> <u>measures is identified through an AQIA, the delivery of these measures will be secured through planning condition or through s106 planning obligations.</u> 17.41 It is recognised that planning can play an important role in improving air quality and reducing individuals' exposure to air pollutants. Whilst planning cannot solve immediate <u>existing</u> air quality issues, <u>it can ensure that</u> has a 	
			role to play so any likely scheme impacts are reasonably <u>effectively</u> mitigated.	
			17.42 It is also important to ensure <u>however that these existing air quality issues, and the</u> cumulative impacts of developments, are responded to in a <u>proactive and effective</u> fair and proportionate way. In order to achieve this, <u>the</u> <u>Council is in the process of updating the AQMA Action Plan and is currently preparing a</u> Low Emission Strategy-will be developed going forward. <u>These documents provide a timely opportunity to address these long-standing issues, and</u> <u>the council will consider a wide range of options and measures, including further support for sustainable transport</u> <u>measures and the possibility of establishing Low Emission/Clean Air Zones, as part of this process. As well as the AQMA Action Plan and the Low Emission Strategy, forthcoming national policy changes are likely to have implications for the local plan policy. The Council is therefore committed to preparing a DPD on the subject of air quality to ensure the local policy framework is both effective and up to date.</u>	
			17.41 The Low Emission Strategy will outline the principles behind defining the scale of a development and its likely impact depending on its location and proximity to exceedance areas and the public. It will be developed in line with emerging best practice and national guidelines and be developed to support the Air Quality Action Plan.	
			Policy DM 5 <u>6</u> Air Quality	
			Proposals that have an impact on air quality that meet the following criteria will be permitted:	

MM44	Policy DM 7 <u>8</u> External	PC/51; PC/112	Amend Policy DM 7 <u>8(1)</u> (iii) as follows: iii. The lighting scheme would not be visually detrimental to its immediate or wider setting, <u>particularly intrinsically</u>	To ensure the policy is consistent to national policy.
MM43	Policy DM 6-<u>7</u> Non- Conformin g Uses	PC/111	Amend policy to read: DM 6 <u>Z</u> : Proposals for development which could create, intensify or expand noisy or noxious uses, or which could <u>potentially</u> generate volume or types of traffic unsuited to the local area, will only be permitted if they meet such other exceptions as indicated by policies elsewhere in this plan <u>where they do not</u> , by way of their operation, cause nuisance to residents or users in the vicinity, and where anticipated adverse impacts on the local road network can be mitigated in accordance with Policy DM21. Proposals will also be required to meet other requirements set out elsewhere in this plan.	To ensure the policy is consistent with achieving sustainable development and is therefore positively prepared.
			 Proposals located close to identified air quality exceedance areas as defined through the Local Air Quality management process will require a full Air Quality Impact Assessment in line with national and local guidance; Proposals within or adjacent to Air Quality Management Areas that are likely to have a negative impact on air quality should identify sources of emissions to air from the development and an Emissions Statement identifying how these emissions will be minimised and mitigated against must be provided; and Proposals in or affecting Air Quality Management Areas or of a sufficient scale to impact local communities should, where necessary, incorporate mitigation measures which are locationally specific and proportionate to the likely impact. Proposals that have an impact on air quality will be permitted, subject to the following criteria being met: Proposals that have an impact on air quality will be permitted, subject to the following criteria being met: Proposals that have an impact on air quality will be permitted, subject to the following criteria being met:	

			Amend Policy DM7 <u>8</u> criterion 2 to read: "Lighting proposals that <u>are within</u> , neighbour or are near enough to significantly affect areas of nature conservation importance, e.g. <u>Special Areas of Conservation</u> , Sites of Special Scientific Interest, National Nature Reserves, and Country Wildlife Sites <u>and Local Wildlife Sites</u> will only be permitted in exceptional circumstances."	
MM45	Policy DM11 Housing Mix	PC/123	 Amend Policy DM11 as below: Policy DM11 SP19 Housing Mix 17.58 Developers will need to access a range of sources, including the SHMA, to help shape their proposals. Local stakeholders, including parish councils, may often be able to provide targeted information that assists an applicant to submit a locally relevant scheme. Neighbourhood Plans can also be used as a mechanism to allow some flexibility and local context while contributing to the overarching strategic needs of the borough. Where affordable housing is proposed or required, the housing register will provide additional guidance. Policy DM11 SP19 (5) Housing Mix 5. The council will work with partners to facilitate support the provision of specialist and supported housing for elderly, disabled and vulnerable people. 	To ensure consistency with national policy and to clarify the Council's role and the relationship between local and neighbourhood plans
MM46	Policy DM12 Density of Housing Developm ent	PC/124	 Amend Policy DM12 as below: Policy DM12 Density of housing development All new housing will be developed at a density that is consistent with achieving good design and does not compromise the distinctive character of the area in which it is situated. <u>Development proposals that fail to make efficient use of land for housing, having regard to the character and location of the area, will be refused permission.</u> Subject to this <u>these</u> overriding considerations: At sites within and elose <u>adjacent</u> to the town centre new residential development will be expected to achieve net densities of between 45 and 170 dwellings per hectare. At <u>other</u> sites <u>within and</u> adjacent to the urban area new residential development will be expected to achieve a net density of 35 dwellings per hectare. At sites within or adjacent to the rural service centres and larger villages as defined under policies SP5-10 and SP11-16 respectively new residential development will be expected to achieve per hectare. In other settlements not listed above new residential development will be expected to achieve a net density of 30 dwellings per hectare.	To ensure the policy is consistent with achieving sustainable development and is therefore positively prepared.
MM47	Policy	PC/126	dwellings per hectare. Development proposals that fail to make efficient use of land for housing, having regard to the character and location of the area, will be refused permission. Amend Policy DM13 as below:	To ensure consistency
(*) (*) (+ /	DM13 Affordable Housing	,	Policy DM13 <u>SP20</u> Affordable Housing 17.61 Viability testing indicates that affordable housing is achievable across the borough on sites of five or more dwellings. <u>The Ministerial Statement published 28th November 2014 refers to the introduction of a threshold for</u> infrastructure contributions. The National Planning Practice Guidance refers to circumstances where infrastructure	with national policy

		 viability testing has assumed the national threshold of 11 dwellings for affordable housing. To support community integration, affordable housing will be provided on-site, and alternative provision will not be accepted unless there are exceptional circumstances that justify it. Any proposals for off-site or financial provision must be made at the time of the application. 17.63 In order to respond to the identified need for affordable housing of different tenures through the period of the plan, the council will seek an indicative target of 70% affordable rented or social rented housing, or a mixture of the two, and 30% intermediate affordable housing (shared ownership and/or intermediate rent). This ratio was used for strategic viability testing purposes and has been shown to be viable. Specific site circumstances may affect the viability of individual proposals and the council recognises that the need for different tenures may also vary over time [2]. [additional paragraph] 17.xx The Government has introduced a vacant building credit to incentivise brownfield development on sites containing vacant buildings. In considering how the vacant building credit should apply to a particular development, the council will consider whether the building has been made vacant for the sole purposes of redevelopment and 	
		 whether the building is covered by an extant or recently expired planning permission for the same or substantially the same development. [2] Through the new Housing and Planning Bill 2015 <u>Act 2016</u>, the Government has signalled its intention to place is placing a duty on local planning authorities to require a proportion of Starter Homes on all reasonably-sized sites. <u>Secondary legislation is expected early 2017and</u> the The council will maintain a watching brief and respond as appropriate. Policy DM13 SP20 Affordable Housing On housing sites or mixed use development sites of five <u>11</u> residential units (gross) or more, and or which have a combined floorspace of greater than 1,000m2 (gross internal area), the council will require the delivery of affordable 	
MM48	Policy DM 1 4 <u>13</u> Local Needs Housing	housing. Amend supporting text to read: Policy DM±4 <u>13 Affordable</u> Local Needs Housing <u>on Rural Exception Sites</u> 17.73 <u>Affordable</u> local needs housing seeks to address the lack of general supply by allowing the development of exception sites under agreed local needs, sustainability and environmental criteria. <u>Exception sites are small sites in locations where sites would not normally be released for housing development.</u> The housing must remain affordable in perpetuity and priority will be given to occupants who <u>meet relevant criteria, i.e. those who</u> have a specified connection to the settlement – often being residential, employment or family. Amend Policy DM±4 <u>13</u> as below: <u>Affordable</u> Local Needs Housing <u>on Rural Exception Sites</u> <u>Outside of Maidstone, the five rural service centres and the five larger villages, The the</u> Council will work with parish councils and local stakeholders to bring forward sustainably located <u>affordable</u> local needs housing at its rural communities. The council will grant planning permission subject to the following criteria.	To ensure consistency with national policy and to ensure the policy is positively prepared.

MM49	Policy DM1 <u>65</u> Gypsy, Traveller and Travelling Showpeop le accommod ation	PC/108; Action 10.6	 2. The development would not result in-inappropriate <u>significant</u> harm <u>to</u> the landscape and rural character of the area, in particular the Kent Downs Area of Outstanding Natural Beauty, and the openness of the Metropolitan Green Belt. Impact on these aspects will be assessed with particular regard to: i Local landscape character ii Cumulative effect – the landscape impact arising as a result of the development in combination with existing <u>lawful</u> caravans; and iii Existing landscape features – development is well screened by existing landscape features and there is reasonable prospect of such features' long term retention. Additional planting should 	For consistency with national policy.
MM50	Policy DM1 <u>76</u> Town Centre Uses	PC/99; PC/100; PC/101	Add a new paragraph after paragraph 17.82 to read; 17.82a A proposal for small scale rural development related to the expansion of an existing rural business or retail development will not be required to comply with Policy DM176. Such development will be assessed under the terms of Policy DM37 or DM40 respectively. Amend paragraph to read: 17.83 <u>An impact assessment will be required for proposals above the Framework's specified threshold of 2,500sqm.</u> In assessing the impact of proposals In Policy DM176 add `or' the end of criterion 1(ii) as follows: 1(ii)of a site allocated for the use proposed. <u>Or</u> Include additional criteria 1(iii) and (iv) to state: (iii) The development is in the countryside and is in accordance with Policy DM37 or Policy DM40; Or	To ensure consistency with national policy.

MM51 Policy DM21 Retention of PC/66; PC/67 Additional criteria to read (in new strategic policy SP22): "X. Within designated Economic Development Areas, the redevelopment of premises and the intro- business uses will be permitted." and	
DM21 PC/67 "X. Within designated Economic Development Areas, the redevelopment of premises and the interview of the second secon	<i></i>
	filling of vacant
Employme " <u>Y. Within designated Economic Development Areas located within the countryside proposals sh</u> nt Sites " <u>quality designs of an appropriate scale and materials are accompanied by significant landscapin</u> <u>edge of, the development.</u> "	
MM52 PC/55; DM24 21: Sestenable Action Merge Policy DM24 Criterion 3 and Policy DM25 Criterion 2 to form a revised Development Mana DM24 21: Action 11.5 DM24 22: Sestenable transport Action 11.5 DM24 21: Assessing the transport impacts of development 25.1 Action 21.1 Sessing the transport impacts of development 35.1 Development proposals must: 1. Demonstrate that the impacts of trips generated to and from the development are accomming development 21.1 Development proposals must: 1.1 Demonstrate that the impacts of trips generated to and from the development are accomming mitigation measures ahead of the development being occupied; 1.1 Demonstrate that development complexis with the requirements of policy DM5 6 for air quintigation measures ahead of the development being occupied; 1.1 Demonstrate that development will be permitted if adequate provision is made, where necc within the overall design and site layout for the following facilities for public transport secured t agreements: 1. Proincy or exclusive provision for public service vehicle access to or through the proposa ii. Safe and convenient passenger waiting facilities, information systems and signed pedd iii. Suitable provision for disabled access to the waiting facilities. 1. Proincy or exclusive provision for public service vehicle access to the waiting	mmodated, rem loration of deliven hold and a satistic on Transport uality. essary and app chrough legal sed development estrian access re relopment area, s of development and pedestrian nsport Assessmanning applicat ig, cycling and legal agreement rest he increase rest in agreement

<u>t sites for</u>	To ensure the policy is positively prepared in order to meet
i <u>gh</u> at the	identified needs and is consistent with achieving sustainable development.
/	To ensure the policy is positively prepared in respect of infrastructure requirements and is consistent with national policy.
nedied or vering	
sfactory t	
propriate,	
ent area; routes; ; and	
nt.	
trips nents and tions for highway in trips se trip nts to <. The during	

			construction.	
[MM53]				
[unused]			[MM number not used]	
MM54	Policy DM2 <u>84</u> Renewable and Low Carbon Energy Schemes	PC/115	Amend DM28 <u>4(</u> 2) to read: 2. The landscape and visual impact of development, with particular regard to any impact <u>development within the</u> on, or the setting of, the Kent Downs AONB <u>or its setting</u> or the setting of the High Weald AONB.	To ensure consistency with national policy.
MM55	Policy DM34 <u>DM30</u> Design Principles in the Countrysid e and supporting text	PC/120; ED 026	 Amend para 19.1 as follows: Policy SP17 sets out the type of development which would be acceptably located within the borough's countryside. The local plan seeks high quality designs in all types of development but policy DM34 sets out additional principles to ensure high quality designs are realised in the borough's countryside. The achievement of high quality design in all developments is important. In addition to the requirements of policy SP17, where development is proposed in the countryside the design principles set out in policy DM30 must be met. Policy DM34 <u>DM30</u> Design principles in the countryside Outside of the settlement boundaries as defined on the policies map, proposals which would create high quality design, satisfy the requirements of other policies in this plan and meet the following criteria will be permitted: Where proposals meet criterion 1, development in the countryside will be permitted if: 1 The type, siting, materials and design, mass and scale of development and the level of activity would maintain, or where possible, enhance local distinctiveness including landscape features; 2 Impacts on the appearance and character of the landscape would be appropriately mitigated. Suitability and required mitigation will be assessed through the submission of Landscape and Visual Impact Assessments to support development proposals in appropriate circumstances; 1. Conserve and enhance the landscape and scenic beauty of the Kent Downs AONB and its setting; 2. Outside of the Kent Downs AONB, not result in harm to landscape of highest value and respect the landscape character of the locality; 3. Proposals would not result in unacceptable traffic levels on nearby roads; unsympathetic change to the character of a rural lane which is of landscape, amenity, nature conservation, or historic or archaeological importance or the errosion of roadside verees; 	To ensure consistency with national policy and the achievement of sustainable development.

	4M56	DM41 <u>37</u> Expansion of existing businesses in rural areas	PC/97; Action 11.10	 4. Where built development is proposed, there would be no existing building or structure suitable for conversion use to provide the required facilities. Any new buildings should, where practicable, be located adjacent to existin buildings or be unobtrusively located and well screened by existing or proposed vegetation which reflect the lan character of the area; and 5. Where an extension or alteration to an existing building is proposed, it would be of a scale which relates sympathetically to the existing building and the rural area; respect local building styles and materials; have no significant adverse impact on the form, appearance or setting of the building, and would respect the architectur historic integrity of any adjoining building or group of buildings of which it forms part. Account should be taken of the Kent Downs AONB Management Plan and the Maidstone Borough Landscape ChaGuidelines SPD. Amend Policy DM41<u>37</u> to read: Expansion of existing businesses in rural areas Where significant adverse impacts on the rural environment and amenity would result from expansion, rural businesses requiring expanded premises should look to relocate to one of the Economic Development Areas idea in policy DM21 or to a site within Maidstone urban area or one of the rural service centres. Where it is demonst that there would be no significant adverse impacts on the rural environment or amenity or that relocation cannot achieved, the expansion of existing industrial or business enterprises which are currently located outside of the settlement boundaries as defined on the policies map will be permitted where:
				 <u>1. Planning permission will be granted for the sustainable growth and expansion of rural businesses in the rural where:</u> 1. There is no significant increase in the site area of the enterprise. Minor increases and rounding off the existin
				will be acceptable; 2. There is no significant addition of new buildings.
				(i) New buildings may be permitted, provided they are small in scale and provided the resultant development as whole is appropriate in scale for the location and can be satisfactorily integrated into the local landscape; 3. (ii) The increase in floorspace would not result in unacceptable traffic levels on nearby roads or a significant increase in use of an existing substandard access;
				4. (iii) The new development, together with the existing facilities, will not result in an unacceptable loss in the a of the area. In particular the impact on nearby properties and the appearance of the development from public r will be of importance; and 5. (iv) The No open storage of materials will be permitted unless can be adequately screened from public view throughout the year.
				2. Where significant adverse impacts on the rural environment and amenity would result from expansion, rural businesses requiring expanded premises should look to relocate to one of the Economic Development Areas idea in policy SP22 or to a site within Maidstone urban area or one of the rural service centres.
ſ	4M57	New Policy DM4	PC/131	Addition of a new policy as follows:
		Developm		Policy DM 4 – Development affecting designated and non-designated heritage assets
		ent affecting		The Planning (Listed Buildings and Conservation Areas) Act 1990 provides specific protection for buildings and a
		designate		special architectural or historic interest. When making a decision concerning a listed building or its setting, the
		d and		must have special regard to the desirability of preserving the building or its setting or any features of special
		non- designate		architectural or historic interest which it possesses. The Act also places the duty on the Council in making its de to pay special attention to the desirability of preserving or enhancing the character or appearance of conservati
		uesignate		

on or re-	
ting	
andscape	
0	
ural and	
haracter	
llalactei	
	To ensure the policy
	is effective.
lentified	
strated	
not be	
e	
1	
<u>al area</u>	
ing site	
5	
22.2	
as a	
t	
amenity	
roads	
/	
<u>a/</u>	
lentified	
	Changes required to ensure that the Local
	Plan is positively
	prepared and
l areas of	justified, and to
<u>e Council</u>	provide a positive
	strategy for the
decisions	historic environment
ntion	to ensure consistency

	d heritage		areas in the borough.	with national policy.
Ċ	assets		The local plan allows some flexibility for the re-use and conversion of historic assets but care must be taken to ensure	
			this does not lead to unacceptable adverse impacts. Small scale changes over time, especially the standardisation of	
			building materials and practices, can erode the special character and appearance of places, and the setting of historic	
			features such as listed buildings and scheduled monuments, which can be crucial in maintaining historic integrity.	
			Policy DM1 provides clear guidelines about the need for development to be planned and designed in a manner which	
			appropriately responds to its historic context and, where possible, positively enhances the historic character of the	
			locality. Character analysis is provided in supporting documents such as the Conservation Area management plans, the	
			Landscape Character Assessment and the specific character area assessment SPDs.	
			Where development is proposed for a site which includes or has the potential to impact on heritage assets, developers	
			must submit an appropriate heritage assessment which analyses the direct and indirect effects of development on	
			those assets. Significance can be defined in this context as the value of a heritage asset to this and future generations	
			because of its heritage interest which may be historic, archaeological, architectural or artistic. Significance derives not	
			only from the heritage asset's physical presence but also from its setting.	
			In the determination of planning applications, the relevant assessment factors, including weighting of potential harm	
			against wider benefits of the development, is set out in detail in the Framework paragraphs 131 to 135 (or as	
			superseded).	
			Policy DM 4 - Development affecting designated and non-designated heritage assets	
			<u>1. Applicants will be expected to ensure that new development affecting a heritage asset incorporates measures to</u>	
			conserve , and where possible enhance, the significance of the heritage asset and, where appropriate, its setting;	
			2. Where appropriate, development proposals will be expected to respond to the value of the historic environment by	
			the means of a proportionate Heritage Assessment which assesses and takes full account of;	
			i. any heritage assets, and their settings, which could reasonably be impacted by the proposals;	
			ii. the significance of the assets; and	
			<i>iii. the scale of the impact of development on the identified significance.</i>	
			3. Where development is proposed for a site which includes or has the potential to include heritage assets with	
			archaeological interest, applicants must submit an appropriate desk-based assessment and, where necessary, a field	
			evaluation.	
			4. The Council will apply the relevant tests and assessment factors specified in the Framework when determining	
			applications for development which would result in the loss of, or harm to, the significance of a heritage asset and/or	
			<u>its setting.</u>	
			5. In the circumstances where the loss of a heritage asset is robustly justified, developers must make the information	
			about the asset and its significance available for incorporation into the Historic Environment Record .	
	Policy ID1	PC/57;	Amend Policy ID1 (2) third sentence to read:	To ensure the policy
	Infrastruct ure	PC/58 (as	Dedicated Planning Agreements (S.106 of the Town and Country Planning Act, 1990) will be used to provide the <u>a</u>	is positively prepared in respect of
	ure Delivery	amende	range of site specific-facilities <u>mitigation</u> , <u>in accordance with the S106 tests</u> , which will normally be provided on-site	infrastructure
		d by	but may where appropriate be provided in an off-site location or via an in-lieu financial contribution.	requirements.
		PC/137)	· · · · · · · · · · · · · · · · · · ·	
		-	Additional criterion to read:	
			Infrastructure schemes that are brought forward by service providers will be encouraged and supported, where they	

			are in accordance with other policies in the local plan. New residential and commercial development will be supported if sufficient infrastructure capacity is either available or can be provided in time to serve it.	
			Insert additional paragraph to ID1 to state:	
			"In order to reflect National Planning Practice Guidance paragraph 107, and also overcome the constraints imposed via	
			the use of S106 agreements and/or Community Infrastructure Levy, normally S278 agreements under the Highways	
			Act 1980 will be used to secure any necessary mitigation in connection with the Strategic Road Network."	
MM59	Monitoring	Inspect	Replace the Monitoring and Local Plan performance targets section of the submission Local Plan (paragraphs 21.1 –	To ensure that the
	and	or's	21.25 inclusive) with the following:	Local Plan is effective
	Review	Agenda to	Monitoring	by monitoring the application of its
		Hearing		policies.
		Session	21.1. Local plan policies will deliver sustainable growth to meet housing, employment and other identified needs and	•
		15	associated infrastructure in a way which also aims to conserve the borough's built and natural heritage.	
			21.2. <u>An effective and proportionate monitoring framework is essential to ensure that the plan delivers the amount</u>	
			and type of development that is required, in the right place and at the right time, and also that any risks to the plan's delivery are highlighted promptly so that correcting action can be implemented in good time.	
			plan's delivery are mighinghted promptly so that correcting action can be implemented in good time.	
			21.3. In developing the local plan allocations and policies, the council has been aware of the risks to delivery and has	
			sought to mitigate these through: a dispersed development strategy which allows a range of landowners and	
			developers the opportunity to contribute to development in the borough; the promotion of sites which are	
			known to be available; and understanding viability and operating a positive and flexible approach where it can	
			be demonstrated that viability would hamper delivery.	
			21.4. The results of monitoring will enable the council to understand the progress being made towards the local plan's	
			key objectives. A comprehensive monitoring framework is set out on the following pages. This identifies targets	
			for key policies in the plan, specific triggers which would indicate that targets may not be met and, in such circumstances, the actions to be taken in response. A number of contextual indicators are also included which,	
			whilst not linked directly to the application of the Local Plan's policies, will provide helpful understanding of	
			broader trends at play in the borough.	
			21.5. The outcomes of monitoring against the identified targets will be reported annually in the Authority Monitoring	
			<u>Report (AMR).</u>	
			<u>Topics</u>	
			21.6. The overall performance of the plan's policies will be monitored through review of appeal decisions and of	
			applications granted as a departure from the Local Plan.	
			21.7. Paragraph 47 of the National Planning Policy Framework sets out the Government's desire to "boost significantly	
			the supply of housing" and hence there must be a strong focus on housing delivery in the monitoring	
			framework. The council will monitor delivery of past and anticipated future housing delivery including its housing	
			trajectory and its 5 year supply position as well as its supply of pitches to meet its need for Gypsy and Traveller	
	I	1		<u> </u>

accommod	lation.				
			will also monitor the delivor orspace created either by		
potential fu	unding sources for e	ach project. It	are set out in the Infrastru is vital to monitor deliver n's growth is coming forw	y of identified sche	mes to ensure
Local Plan.		·	of further monitoring indic	ators addressing th	e full scope of a
Indicator No.	<u>Indicator</u>	<u>Target</u>	<u>Trigger</u>	<u>Action</u>	<u>Policy</u>
General/Whole	<u>Plan</u>				
<u>M1</u>	<u>Number and</u> <u>nature of</u> <u>departures from</u> <u>the Local Plan</u> <u>granted consent</u> <u>per year</u>	[<u>no specific</u> <u>target]</u>	<u>Analysis of departures</u> <u>reveals a significant</u> <u>trend/issue in the nature</u> <u>of departures obtaining</u> <u>consent</u>	<u>Consider the need</u> <u>for changes to the</u> <u>Local Plan as part</u> <u>of a Local Plan</u> <u>Review.</u>	<u>Whole</u> <u>Plan</u>
<u>M2</u>	<u>Appeals lost</u> against Local <u>Plan policy per</u> <u>year</u>	[no specific target]	Analysis of appeal decisions reveals a significant policy omission/issue	<u>Consider the need</u> <u>for changes to the</u> <u>Local Plan as part</u> <u>of a Local Plan</u> <u>Review</u>	<u>Whole</u> <u>Plan</u>
<u>M3</u>	Successful delivery of the schemes in the Infrastructure Delivery Plan (IDP) required to support the development in the Local Plan funded through CIL, developer contributions, New Homes Bonus and other funding sources.	<u>Timely</u> <u>delivery of</u> <u>the critical</u> <u>and essential</u> <u>schemes</u> <u>identified in</u> <u>the IDP</u>	Annual update of the IDP identifies risks to the delivery of critical/essential schemes; including • Risk of a shortfall in funding • Risk to the timing of delivery	<u>Identify actions</u> <u>which would</u> <u>overcome barriers</u> <u>to delivery of the</u> <u>infrastructure.</u> <u>Consider the need</u> <u>for a review of the</u> <u>IDP</u>	<u>ID1</u>
Housing	1		1	1	1
<u>M4</u>	Progress on	Timely	Persistent shortfall in	<u>Review</u>	<u>H1</u>

ortunities :e. dicates that the	
the	

	<u>allocated housing</u> <u>sites per annum.</u>	<u>delivery of</u> <u>allocated</u> <u>sites</u>	<u>annual completions on</u> <u>allocated sites compared</u> <u>with target rates in the</u> <u>trajectory</u>	<i>deliverability of</i> <i>housing sites and</i> <i>address barriers to</i> <i>delivery including</i> <i>bringing sites</i> <i>contained within</i> <i>the long term</i> <i>trajectory forward,</i> <i>where necessary.</i>	<u>RMX1</u>
<u>M5</u>	<u>Predicted</u> <u>housing delivery</u> <u>in next 5 years</u> <u>(including NPPF</u> <u>buffer)</u>	<u>The target is</u> <u>the</u> <u>cumulative</u> <u>housing</u> <u>target for</u> <u>that 5 year</u> <u>period</u>	<u>A 5 year housing land</u> <u>supply cannot be</u> <u>demonstrated taking into</u> <u>account previous delivery</u> <u>and future targets</u>	Reviewdeliverability ofhousing sites andbroad locations (asappropriate),including bringingsites containedwithin the longterm trajectoryforward.Consider need forcall for sites.	<u>SS1</u>
<u>M6</u>	<u>Housing</u> <u>trajectory:</u> <u>Predicted</u> <u>housing delivery</u> <u>in next 15 years</u>	<u>The target is</u> <u>the</u> <u>annualised</u> <u>cumulative</u> <u>housing</u> <u>target for</u> <u>that 15 year</u> <u>period.</u>	<u>A supply of housing</u> <u>cannot be demonstrated</u> <u>for the remaining plan</u> <u>period</u>	<u>Consider need for</u> <u>review of housing</u> <u>land supply</u>	<u>SS1</u>
<u>MZ</u>	<u>Windfalls:</u> <u>delivery of</u> <u>housing on</u> <u>unidentified sites</u>	Number of completions corresponds with windfall allowance. Location of all types of windfalls corresponds with spatial strategy.	<u>Windfalls over phasing</u> <u>period (3-5 years)</u> <u>deviate significantly from</u> <u>the windfall allowance.</u> <u>Windfalls deviate</u> <u>significantly from the</u> <u>spatial strategy over</u> <u>phasing period (3-5</u> <u>years)</u>	Reconsider windfallallowance elementof housingtrajectory and itscontribution tooverall housingland supply.Consider whetherpolicy changes arerequired to bringabout greaterconsistency andlimit greenfielddevelopment aspart of the reviewof the Local Plan.	<u>SS1</u>
<u>M8</u>	<u>Prior Notification</u> <u>office to</u> <u>residential</u> <u>conversions in</u> <u>the town centre</u>	<u>The number</u> <u>of</u> <u>completions</u> <u>corresponds</u> <u>with the</u> <u>allowance</u>	<u>Completions over a</u> <u>phasing period (3-</u> <u>5years) deviate</u> <u>significantly from the</u> <u>allowance made in the</u> <u>trajectory</u>	<u>Reconsider this</u> <u>element of the</u> <u>housing trajectory</u> <u>and its contribution</u> <u>to overall housing</u> land supply	<u>SS1</u>

		1				
		<u>made in the</u> <u>trajectory.</u>				
<u>M9</u>	Number of entries on the self-build register. Number of plots for self-build units consented per annum	Number of self-build plots consented over a phasing period (3-5 years) corresponds to the borough- specific interest on the self-build register.	Sustained low delivery of self-build plots over a phasing period (3-5 years) compared with registered interest.	<u>Review approach</u> <u>towards self-build</u> <u>plot provision,</u> <u>including with</u> <u>Registered</u> <u>Providers and</u> <u>housebuilders.</u>	<u>SP19</u>	
<u>M10</u>	<u>Number of</u> <u>dwellings of</u> <u>different sizes</u> <u>(measured by</u> <u>number of</u> <u>bedrooms)</u> <u>consented per</u> <u>annum</u>	<u>Mix of</u> <u>dwellings</u> <u>consented</u> <u>corresponds</u> <u>to the</u> <u>dwelling size</u> <u>mix outlined</u> <u>in the SHMA.</u>	Sustained and significant mismatch in the dwelling mix consented compared with that outlined in the SHMA over a phasing period (3-5 years).	<u>Review</u> interpretation of Policy SP19 <u>Work with</u> housebuilders to identify and address the mismatch.	<u>SP19</u>	
<u>M11</u>	<u>Number and</u> <u>tenure of</u> <u>affordable homes</u> <u>delivered</u> (including starter <u>homes)</u>	<u>Number and</u> <u>tenure of</u> <u>affordable</u> <u>homes</u> <u>completed/co</u> <u>nsented per</u> <u>annum</u> <u>matches</u> <u>policy</u> <u>requirement</u>	Affordable housing delivery over phasing period (3-5 years) falls significantly below annual requirement <u>Tenure of affordable</u> housing delivered over phasing period (3-5 years) deviates significantly from indicative policy target	Work with RegisteredProviders to secure greater delivery or change to tenure of deliveryPromote council owned sites for affordable housing.Review interpretation of approach regarding off-site contributions.	<u>SP20</u>	
<u>M12</u>	Affordable housing as a proportion of overall housing delivery in qualifying geographical areas consented/ completed	<u>SP20</u> percentage requirements achieved on all qualifying development <u>s in</u> geographical areas.	Proportion of affordable housing delivered in the respective geographical areas over phasing period (3-5 years) deviates significantly from indicative policy targets	<u>Review approach</u> <u>towards affordable</u> <u>housing provision,</u> <u>including with</u> <u>Registered</u> <u>Providers</u>	<u>SP20</u>	

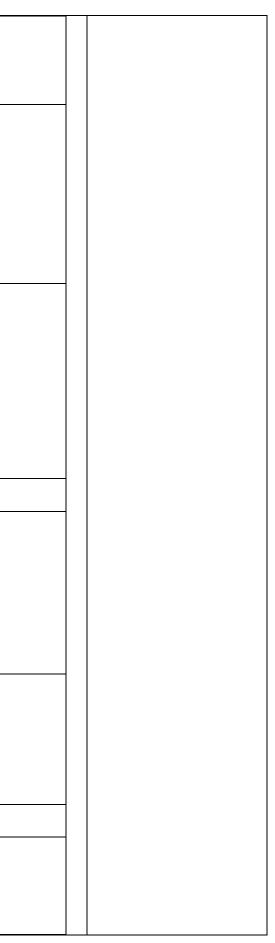
		<u>relative to Policy</u> <u>SP20</u> <u>requirements.</u>				
	<u>M13</u>	<u>Density of</u> <u>housing</u> <u>development in</u> <u>Policies DM12,</u> <u>H1</u>	Achievement of overall net housing densities specified in Policy DM12 in/adjacent to the town centre, urban area, Rural Service Centres and Larger Villages.	<i>Evidence of a trend in achieved net densities significantly above/below the rates specified in Policy DM12, H1</i>	<u>Consider the need</u> <u>for a review of</u> <u>housing land</u> <u>supply (trajectory)</u> <u>Consider the need</u> <u>to revise indicative</u> <u>densities as part of</u> <u>a Local Plan</u> <u>Review</u>	<u>DM12</u> <u>H1</u>
	<u>M14</u>	<u>Number of</u> <u>nursing and care</u> <u>homes delivered</u>	<u>Net number</u> of nursing/care home places completed/ consented over 5 year period matches requirement (including any backlog)	Evidence of policy not being effective in delivering additional places including: • low numbers of places consented/comple ted relative to identified needs • significant number of refused applications	<u>Liaise with</u> <u>providers to</u> <u>identify barriers to</u> <u>delivery</u>	<u>DM14</u>
	<u>M15</u>	<u>Number of</u> <u>applications on</u> <u>the Housing</u> <u>Register</u>	[no specific target] This is a contextual indicator to monitor wider changes in social housing demand.	[no specific trigger]	[no specific action]	
	<u>M16</u>	<u>Number of</u> <u>homeless</u> <u>households in</u> <u>the borough</u>	[no specific target] This is a contextual indicator to monitor wider changes in social	[no specific trigger]	[no specific action]	

 		•				1
		<u>housing</u> <u>demand.</u>				
<u>M17</u>	<u>House price:</u> earnings ratio	[no specific target]	[no specific trigger]	[no specific action]		
		<u>This is a</u> <u>contextual</u> <u>indicator to</u> <u>monitor</u> <u>wider</u> <u>changes in</u>				
		<u>the local</u> <u>housing</u> <u>market.</u>				
<u>Employment</u>						
<u>M18</u>	<u>Total amount of</u> <u>B class</u> <u>employment</u>	<u>Net increase</u> <u>in B class</u> <u>floorspace</u>	Evidence of persistent under provision of employment land and/or	<u>to delivery can be</u> <u>overcome e.g.</u>	<u>551</u>	
	<u>floorspace</u> <u>consented/compl</u> <u>eted by type per</u> <u>annum</u>	<u>sufficient to</u> <u>meet</u> <u>identified</u> <u>needs by</u> <u>2031</u>	Local Plan sites not meeting the economy's requirements including: • Slow/no delivery of allocated sites • Significant B class	<u>though the</u> <u>Development</u> <u>Management</u> <u>process, including</u> <u>resolving specific</u> <u>site constraints</u>		
			<i>land supply on</i> windfall sites in addition to and/or in preference to	<u>Consider the need</u> for changes to the employment land strategy as part of		
			<u>the</u> <u>allocations/EDAs</u> • <u>Significant non B</u> <u>class floorspace</u>	<u>the Local Plan</u> <u>review</u>		
			being delivered on allocated sites/EDAs • Overall delivery falling short of			
			<u>identified</u> <u>requirements</u>			
<u>M19</u>	<u>Amount of B</u> <u>class floorspace</u> <u>by type</u> <u>consented/compl</u> <u>eted within</u> <u>Economic</u>	<u>Net increase</u> <u>in B class</u> <u>floorspace</u> <u>within EDAs</u>	<u>As above</u>	<u>As above</u>	<u>5P22</u>	
	<u>Development</u> <u>Areas per annum</u>					

	<u>M20</u>	<u>Amount of B</u> <u>Class floorspace</u> <u>by type</u> <u>consented/compl</u> <u>eted on allocated</u> <u>sites per annum</u>	<u>Timely</u> <u>delivery of</u> <u>allocated</u> <u>sites</u>	<u>As above</u>	<u>As above</u>	<u>SS1</u> <u>EMP1</u> <u>RMX1</u>
	<u>M21</u>	Amount of land/floorspace within Economic Development Areas and allocated sites and elsewhere lost to non B class uses	<u>No net loss</u> of employment (B1, B2 and <u>B8)</u> floorspace within EDAs and allocated sites and elsewhere	<u>As above</u>	<u>As above</u>	<u>SP22</u> <u>EMP1</u>
	<u>M22</u>	<u>Percentage</u> <u>unemployment</u> <u>rate</u>	[no specific target] This is a contextual indicator to monitor wider changes in the local economy.	[no specific trigger]	[no specific action]	
	<u>M23</u>	<u>Number of jobs</u> <u>in the borough</u>	[no specific target] This is a contextual indicator to monitor wider changes in the local economy.	[no specific trigger]	[no specific action]	
	<u>Retail</u>					
	<u>M24</u>	<u>Amount of</u> <u>additional</u> <u>comparison and</u> <u>convenience</u> <u>retail floorspace</u> <u>consented/compl</u> <u>eted per annum</u>	Net increase in convenience and comparison floorspace sufficient to keep pace with identified needs and in appropriate locations up	Evidence of Local Plan policies and/or sites notmeeting the identified need for additional retail floorspace, including:• Slow/no delivery of allocated sites• Significant retail floorspace being delivered on sequentially less preferable sites in	Identify if barriersto delivery can beovercome e.g.though theDevelopmentManagementprocess, includingresolving specificsite constraints.Consider the needfor changes to theretail	<u>SS1</u>


			<u>to 2031</u>	addition to/in preference to allocations • Pipeline supply of convenience/ comparison floorspace falling significantly below the forecast requirement over phasing period (5 years)	<i>allocations/policies <u>as part of the Local</u> <u>Plan review</u></i>	
	<u>M25</u>	<u>Amount of</u> <u>convenience and</u> <u>comparison retail</u> <u>floorspace</u> <u>consented/compl</u> <u>eted on allocated</u> <u>sites per annum.</u>	<u>Timely</u> <u>delivery of</u> <u>allocated</u> <u>sites</u>	<u>As above</u>	<u>As above</u>	<u>SS1</u> <u>RMX1</u>
	<u>M26</u>	<u>Proportion of</u> <u>non-A1 uses in</u> <u>primary shopping</u> <u>frontages</u>	<u>All 8 Primary</u> <u>shopping</u> <u>frontages</u> <u>contain at or</u> <u>above 85%</u> <u>A1.</u>	<u>Individual frontages</u> <u>falling significantly below</u> <u>85% of A1</u> <u>And/or</u> <u>Significant number (e.g.</u> <u>4 of the 8 frontages) fall</u> <u>below 85 %;</u>	<u>Consider the need</u> <u>for changes to the</u> <u>retail policies as</u> <u>part of a review of</u> <u>the Local Plan</u>	<u>DM27</u>
	Gypsies, Travellers	& Travelling Sho	wpeople accol	mmodation		1
	<u>M27</u>	<u>Annual delivery</u> of permanent pitches/plots (allocated and unidentified sites)	Net increase in permanent pitches/plots sufficient to keep pace with identified needs up to 2031	<u>The number of</u> <u>permanent pitches/plots</u> <u>consents granted</u> <u>significantly above or</u> <u>below identified needs</u> <u>over phasing period (5</u> <u>years)</u>	<u>Consider the need</u> for changes to the <u>Local Plan</u> <u>allocations and/or</u> <u>revising the</u> <u>allocation policies</u> <u>as part of a review</u> <u>of the Local Plan</u>	<u>SS1</u> <u>GT1</u> <u>DM15</u>
	<u>M28</u>	<u>Delivery of</u> <u>permanent</u> <u>pitches on</u> <u>allocated sites</u>	<u>Timely</u> <u>delivery of</u> <u>allocated</u> <u>sites</u>	Evidence of Local Plansites not meeting theidentified need foradditional Gypsy andTraveller pitchesincluding:• low/no delivery ofallocated sites• Significantnumber of pitchespermitted on	<u>Consider the need</u> <u>for changes to the</u> <u>Local Plan</u> <u>allocations and/or</u> <u>revising the</u> <u>allocation policies</u> <u>as part of a review</u> <u>of the Local Plan</u>	<u>SS1</u> <u>GT1</u>

			<u>unidentified sites</u> <u>in addition to/in</u> <u>preference to</u> <u>allocations</u>		
<u>M29</u>	<u>Five year supply</u> <u>position</u>	<i>Five year</i> supply of Gypsy pitches in place.	<u>No confirmed five year</u> <u>supply of Gypsy pitches.</u>	<u>The lack of a 5</u> <u>year land supply</u> <u>will be a significant</u> <u>consideration in</u> <u>planning decisions</u> <u>when considering</u> <u>applications for the</u> <u>grant of temporary</u> <u>planning</u> <u>permission</u>	<u>SS1</u>
<u>M30</u>	<u>Number of</u> <u>caravans</u> <u>recorded in the</u> <u>bi-annual</u> <u>caravan count</u>	[no specific target] This is a contextual indicator to provide a snap shot of Gypsy provision in the borough.	[no specific trigger]	[no specific action]	
<u>Heritage</u>					
<u>M31</u>	Number of and nature of cases resulting in a loss of designated heritage asset as a result of development	No loss of designated heritage assets over the monitoring period as a result of development	<u>Analysis of the relevant</u> <u>consents shows a loss of</u> <u>designated heritage</u> <u>assets over the</u> <u>monitoring period as a</u> <u>result of development</u>	<u>Review reasons for</u> <u>loss to ensure</u> <u>correct application</u> <u>of Local Plan</u> <u>policies.</u>	<u>DM4</u>
<u>M32</u>	<u>Change in the</u> <u>number of</u> <u>entries on</u> <u>Historic</u> <u>England's</u> <u>Heritage at Risk</u> <u>register</u>	<u>Decrease in</u> <u>the number</u> <u>of entries</u> <u>from 2016</u> <u>baseline</u>	<i>Sustained increase in the <u>number of entries from</u> 2016 baseline</i>	<u>Review approach</u> <u>towards</u> <u>interventions,</u> <u>including with</u> <u>potential</u> <u>stakeholders and</u> <u>landowners</u>	<u>SP18</u>
Natural Environme	ent - Biodiversity				
<u>M33</u>	Loss of designated wildlife sites as a result of development (hectares)	<u>No loss of</u> <u>designated</u> <u>wildlife sites</u> <u>as a result of</u> <u>development</u> (hectares)	<u>Analysis of the relevant</u> <u>consents shows a loss of</u> <u>designated wildlife sites</u> <u>over the monitoring</u> <u>period as a result of</u> <u>development</u>	<u>Review reasons for</u> <u>loss to ensure</u> <u>correct application</u> <u>of Local Plan</u> <u>policies</u>	<u>DM3</u>



		I	1			
<u>M34</u>	<u>Loss of Ancient</u> <u>Woodland as a</u> <u>result of</u> <u>development</u> <u>(hectares)</u>	<u>No loss of</u> <u>Ancient</u> <u>Woodland as</u> <u>a result of</u> <u>development</u> <u>(hectares)</u>	Analysis of the relevant consents shows a loss of Ancient Woodland over the monitoring period as a result of development	<u>Review reasons for</u> <u>loss to ensure</u> <u>correct application</u> <u>of Local Plan</u> <u>policies</u>	<u>DM3</u>	
Agricultural Land				1		
<u>M35</u>	<u>Loss of the best</u> <u>and most</u> <u>versatile</u> <u>agricultural land</u> <u>as a result of</u> <u>development</u> (hectares)	<u>No overall</u> <u>loss of the</u> <u>best and</u> <u>most</u> <u>versatile</u> <u>agricultural</u> <u>land as a</u> <u>result of</u> <u>consented</u> <u>development</u> <u>on non-</u> <u>allocated</u> <u>sites (major</u> <u>applications</u> <u>only)</u>	<u>Analysis of the relevant</u> <u>consents shows a</u> <u>significant overall</u> <u>reduction in the amount</u> <u>of the best agricultural</u> <u>land over the monitoring</u> <u>period as a result of</u> <u>consents for major</u> <u>development on non-</u> <u>allocated sites</u>	<u>Review whether a</u> <u>specific change of</u> <u>approach is needed</u> <u>through the</u> <u>development</u> <u>management</u> <u>process and/or at a</u> <u>review of the Local</u> <u>Plan.</u>		
Good Design and S	Sustainable Desig	<u>n</u>				
<u>M36</u>	<u>Number of</u> <u>qualifying</u> <u>developments</u> <u>failing to provide</u> <u>BREEAM very</u> <u>good standards</u> <u>for water and</u> <u>energy credits</u>	No qualifying development s fail to provide BREEAM very good standards for water and energy credits over the monitoring period	<u>Analysis of the relevant</u> <u>consents shows that</u> <u>qualifying developments</u> <u>are failing to comply with</u> <u>the terms of Policy DM2.</u>	<u>Review reasons for</u> <u>failure to comply,</u> <u>to ensure correct</u> <u>application of Local</u> <u>Plan policies.</u>	<u>DM2</u>	
<u>M37</u>	<u>Completed</u> <u>developments</u> <u>performing well</u> <u>in design</u> <u>reviews.</u>	<u>No sustained</u> <u>failure in the</u> <u>application of</u> <u>Policy DM1</u> <u>identified</u> <u>through the</u> <u>design</u> <u>reviews</u> <u>undertaken</u> <u>during a</u> <u>phasing</u> <u>period (3 – 5</u> <u>years)</u>	<u>Analysis of review</u> <u>outcomes reveals a</u> <u>sustained failure in the</u> <u>application of Policy DM1</u> <u>over a phasing period (3</u> <u>– 5 years)</u>	<u>Review the</u> <u>application of</u> <u>Policy DM1 in the</u> <u>development</u> <u>management</u> <u>process.</u>	<u>DM1</u>	

Open space					
<u>M38</u>	Loss of designated open space as a result of development (hectares)	<u>No loss of</u> <u>designated</u> <u>open space</u> <u>as a result of</u> <u>development</u> <u>(hectares)</u>	<u>Analysis of the relevant</u> <u>consents shows a loss of</u> <u>designated open space</u> <u>over the monitoring</u> <u>period as a result of</u> <u>development</u>	<u>Review reasons for</u> <u>loss to ensure</u> <u>correct application</u> <u>of Local Plan</u> <u>policies.</u>	<u>DM19</u>
<u>M39</u>	<u>Delivery of open</u> <u>space allocations</u>	<u>Open space</u> <u>allocations</u> <u>delivered as</u> <u>part of the</u> <u>planning</u> <u>consent for</u> <u>associated</u> <u>housing</u> <u>development</u>	<u>Open space allocations</u> <u>are not delivered as part</u> <u>of the planning consent</u> <u>for associated housing</u> <u>development</u>	<u>Review reasons for</u> <u>failure to comply,</u> <u>to ensure correct</u> <u>application of Local</u> <u>Plan policies.</u>	<u>OS1</u>
<u>M40</u>	Delivery of new or improvements to existing designated open space in association with housing and mixed use developments	Delivery of new or improvement s to existing designated open space in accordance with Policy DM19 and, where appropriate, Policy H1.	<u>Open space</u> <u>improvements and new</u> <u>open space is not</u> <u>delivered in accordance</u> <u>with DM19 and, where</u> <u>appropriate, Policy H1.</u>	<u>Review reasons for</u> <u>failure to comply,</u> <u>to ensure correct</u> <u>application of Local</u> <u>Plan policies.</u>	<u>DM19</u> <u>H1</u>
Air Quality				I	
<u>M41</u>	Progress in achieving compliance with EU Directive/nationa I regulatory requirements for air quality within the AQMA	Improvemen <u>t in air</u> <u>quality at</u> <u>identified</u> <u>exceedance</u> <u>areas</u> <u>measured</u> <u>from the</u> <u>2011</u> <u>baseline and</u> <u>from</u> <u>previous</u> <u>year. New</u> <u>"existing"</u> <u>baseline to</u> <u>also be</u> <u>established.</u>	Evidence of worsening situation in respect of air quality at exceedance areas and/or elsewhere within the AQMA.	Review reasons for loss to ensure correct application of LP policies.Identify if barriers to improving air quality can be overcome e.g. though the Development Management process, including resolving specific site constraints;Consider the need for updates to the Air Quality Action Plan and/or policies for sustainable	<u>SP23, DM6</u> <u>DM21</u>



<u>M42</u>	Applications accompanied by an Air Quality Impact Assessment (AQIA) which demonstrate that the air quality impacts of development will be mitigated to acceptable levels.	<u>All</u> <u>applications</u> <u>demonstrate</u> <u>compliance</u> <u>with Policy</u> <u>DM6</u> <u>requirements</u> <u>-</u>	<u>Applications being</u> <u>refused due to non-</u> <u>compliance with Policy</u> <u>DM6</u>	transport and air quality as part of a review of the Local Plan. Consider need for production of local planning guidance to provide further detail on the delivery and implementation of DM6. Consider the need for updates to the Air Quality Action Plan and/or policies for sustainable transport and air quality as part of a review of the Local Plan.	<u>DM6</u>
<u>Infrastructure</u> <u>M43</u>	<u>Planning</u> <u>obligations –</u> <u>contribution</u> <u>prioritisation</u> (Policy ID1(4))	Developer contributions accord with the prioritisation where appropriate over the monitoring year.	<u>Analysis reveals that</u> <u>significant deviations</u> <u>from contribution</u> <u>prioritisation are</u> <u>occurring</u>	<u>Identify reasons</u> <u>for deviation and</u> <u>consider the need</u> <u>to review the</u> <u>approach</u>	<u>ID1</u>
<u>M44</u>	<u>Planning</u> <u>obligations –</u> <u>number of</u> <u>relevant</u> <u>developments</u> <u>with planning</u> <u>obligations</u>	Developer contributions are achieved where needs generated by the development are identified.	<u>Analysis reveals that</u> <u>contributions are not</u> <u>being made in a</u> <u>significant proportion of</u> <u>cases despite the</u> <u>identification of needs</u> <u>arising</u>	<u>Identify reasons</u> <u>for non-</u> <u>contributions and</u> <u>consider the need</u> <u>to review the</u> <u>approach and/or</u> <u>viability evidence</u>	<u>ID1</u>
<u>M45</u>	<u>Delivery of</u> <u>infrastructure</u> <u>through planning</u> <u>obligations/condi</u> <u>tions</u>	<u>All</u> <u>measure/fina</u> <u>ncial</u> <u>contributions</u> <u>secured</u> <u>through</u> <u>planning</u> <u>obligations/c</u> <u>onditions are</u> <u>delivered/sp</u> <u>ent.</u>	<u>Analysis reveals that</u> <u>measures secured</u> <u>through planning</u> <u>obligations/conditions</u> <u>are not being delivered</u>	<u>Identify reasons</u> <u>for non-delivery</u> <u>and consider the</u> <u>need to review to</u> <u>review the</u> <u>approach and/or</u> <u>viability evidence</u>	<u>ID1</u> <u>SP1-</u> <u>SP16, SP23,</u> <u>DM6</u>

						
<u>M46</u>	<u>Introduction of</u> <u>CIL</u>	<u>CIL</u> <u>introduced</u> <u>by Autumn</u> <u>2017</u>	Delay to timetable and/or <u>Government changes to</u> <u>CIL framework</u>	<u>Reconsideration of</u> <u>CIL's introduction</u> <u>and/or timing</u>	<u>ID1</u>	
<u>Transport</u>						
<u>M47</u>	<i><u>Identified</u> <u>transport</u> <u>improvements</u> <u>associated with</u> <u>Local Plan site</u> <u>allocations</u></i>	<u>Timely</u> <u>delivery of</u> <u>the identified</u> <u>transport</u> <u>improvement</u> <u>s associated</u> <u>with Local</u> <u>Plan site</u> <u>allocations</u>	Identification of risks to the implementation of required schemes including • delivery delay • potential funding shortfall	Identify measures to overcome barriers to delivery. Consider the need to review the ITS	<u>H1</u> <u>H2</u> <u>RMX1</u> <u>EMP1</u>	
<u>M48</u>	<u>Sustainable</u> <u>transport</u> <u>measures to</u> <u>support the</u> <u>growth identified</u> <u>in the Local Plan</u> <u>and as set out in</u> <u>the Integrated</u> <u>Transport</u> <u>Strategy (ITS)</u> <u>and the Walking</u> <u>& Cycling</u> <u>Strategy</u>	Timely delivery of sustainable transport improvement s to support the growth identified in the Local Plan.Achievement of the targets set out in paragraph 9.2 of the ITS.	<i>Failure to identify specific</i> <i>measures to accord with</i> <i>Policy DM21 (2).</i> <i>Failure to deliver the</i> <i>specific measures</i> <i>identified.</i> <i>Failure to achieve targets</i> <i>in paragraph 9.2 of the</i> <i>ITS</i>	<u>Consider the need</u> <u>to review the ITS</u>	<u>SP23, DM21</u>	
<u>M49</u>	<u>Provision of</u> <u>Travel Plans for</u> <u>appropriate</u> <u>development</u>	<u>All qualifying</u> <u>development</u> <u>to provide a</u> <u>satisfactory</u> <u>Travel Plan.</u>	<u>Analysis reveals a</u> <u>significant number of</u> <u>qualifying developments</u> <u>failing to provide an</u> <u>adequate Travel Plan.</u>	<i>Identify reasons</i> <i>for non-provision</i> <i>and consider the</i> <i>need to review the</i> <i>approach</i>	<u>SP23, DM21</u>	
<u>M50</u>	<u>Achievement of</u> <u>modal shift</u> <u>through:</u>	[<u>no specific</u> <u>target]</u>	[no specific trigger]	[no specific action]		

			• No significant worsening of congestion as a result of development This is a contextual indicator to monitor modal shift. • Reduced long stay town centre car park usage This is a contextual indicator to monitor modal shift. • Improved ratio between car parking costs and bus fares Improved ratio
MM60	Monitoring and Review	PC/84	Amend paragraphs 21.26 to 21.30 to read as follows: Review of the Local Plan
			21.26 It is important to ensure that an up-to-date planning policy framework is maintained to help meet ident need and coordinate well planned development and supporting infrastructure.
			21.27 The council is confident that the Local Plan can deliver the substantial growth required to meet objectiv assessed need over the plan period. Existing planning consents and development interest and activity clearly demonstrate that substantial development will be delivered in the earlier parts of the plan period. Allocations local plan offer a degree of certainty to developers and a dispersed approach to site allocations allows a range landowners and developers the opportunity to contribute to development in the borough. When considering p the Borough Council takes a positive approach to sustainable development which reflects the NPPF. The local seeks a number of benefits from development but retains a flexible approach where it can be demonstrated the viability would hamper delivery.
			21.28 To ensure the Plan continues to be up to date, a first review of the Local Plan will be adopted by the tai
			of April 2021. This review process will enable key pieces of evidence to be updated and any consequent chan aspects of the Plan to be made as a result. Matters which this first review may need to consider include an up
			assessment of housing needs and the need to make specific housing site allocations, including at the Lenham
			<u>Invicta Barracks broad locations. An updated understanding of employment land needs may also be merited,</u> particular the need for new office floorspace, and additional land allocations could be required as a result. Tra
			measures may also need to form part of the review including the case for the Leeds-Langley Relief Road and
			alternatives to it, as well as other sustainable transport measures. The review may also be the opportunity to reconsider progress with the Syngenta and Baltic Wharf sites. It is likely to be prudent to extend the plan per
			part of the review process.
			21.28 Progress in delivery into the longer term will depend on a number of factors, including national and inte economic and environmental factors. Similarly, the need for development and the planning policy context may the longer term is reached.
			21.29 The council will monitor policies in the plan annually following its adoption using this framework. Monite the key local plan targets will indicate if there is a need to amend the approach in parts of the plan.


ified	To ensure consistency with national policy, and that the plan is positively prepared, effective and justified.
ely	
in the of roposals, plan nat	
g <u>et date</u> g <u>es to</u> odated and in insport	
od as	
rnational / shift as	
ring of	

MM61	Restructur ing of Chapters in the Plan	PC/118;	 SP18: Amend chapters of the submitted plan; amalgamate Chapters 4,5,6,8,9,11,13,15, and 20 to be called Chapter 4 'Strategic Policies'; Amend chapters of the submitted plan; amalgamate Chapters 7,10,12,14 and 16 to be called Chapter 5 'Strategic Site Policies'. Rename Policy DM11 as Policy SP1819 and remove from Chapter 17 and add to new Chapter 4 'Strategic Policies'; Rename Policy DM13 as Policy SP1920 and remove from Chapter 17 and add to new Chapter 4 'Strategic Policies'; Rename Policy DM20 as Policy SP2921 and remove from Chapter 17 and add to new Chapter 4 'Strategic Policies'; Rename Policy DM21 as Policy SP2422 and remove from Chapter 17 and add to new Chapter 4 'Strategic Policies'; Rename Policy DM24 as Policy SP2423 - retain criteria 1) and 2) and merge with DM25 criterion 1) to form a new Strategic Policy in Chapter 4 'Strategic Policies'; Remove Policy DM24 criterion 3) and merge with Policy DM25 criterion 2) - renumber as Policy DM24 'Sustainable Transport'; Consequently delete reference to Policy DM25. Move Policy ID1 to the new Chapter 4 'Strategic Policies'. Amend paragraph 2.5: 	To ensure consistency with national policy, and to clarify the relationship between local and neighbourhood plans.


strategic development needs set out in the local plan and plan positively to support local development. plans must be prepared in accordance with the National Planning Policy Framework and be in general of the strategic policies of the adopted Maidstone Borough Local Plan <u>(Policies SP1 to SP23; H1, H2, OS1, EMP1 and ID1 as well as Strategic Site Policies H1(1) – (66), GT1(1) – (16), H2(1) – (3), RMX1(1) – (2)</u>	conformi <u>, GT1, R</u> 5) and E
<u>– (4)).</u> Whilst general conformity to an emerging local plan is not a legal requirement, the reasoning an informing the local plan process may be relevant to the consideration of the basic conditions against w neighbourhood plan is tested. Where neighbourhood planning has been undertaken before an up to da in place, the council has taken an active role in advising and supporting the local neighbourhood plan t evidence and information.	/hich a ate local
Forewordxx	
1. Introduction to Maidstone Borough Local Planxx	
2. Key Influencesxx	
National policy and guidancexx	
Local plans and strategiesxx	
The evidence basexx	
Sustainability appraisal and habitat regulations assessmentxx	
Duty to Cooperatexx	
Test of soundnessxx	
3. Spatial portraitxx	
Spatial portraitxx	
Key local issues	
Spatial vision and objectives	
4. Spatial Strategy <u>Strategic Policies</u> xx	
Policy SS1 Maidstone borough spatial strategyxx	
Key Diagram	
Policy SP1 Maidstone urban area	
Policy SP2 Maidstone urban area: north west strategic development location xx	
Policy SP3 Maidstone urban area: south east strategic development location xx Policy SP4 Maidstone town centre	
Policy SP5 Rural Service Centres Policy SP6 Harrietsham Rural Service Centre	
Policy SP7 Headcorn Rural Service Centre	
Policy SP8 Lenham Rural Service Centre	
Policy SP9 Marden Rural Service Centre	
Policy SP10 Staplehurst Rural Service Centre	
Policy SP11 Larger Villagesxx	
Policy SP12 Boughton Monchelsea Larger Villagexx	
Policy SP13 Coxheath Larger Villagexx	
Policy SP14 Eyhorne Street (Hollingbourne) Larger Villagexx	
Policy SP15 Sutton Valence Larger Village	
Policy SP16 Yalding Larger Village	
Policy SP17 Countrysidexx	
Policy SP18 Historic environment	
Policy DM11 <u>SP19</u> Housing mix	
Policy DM13 <u>SP20</u> Affordable housing	
Policy DM20 <u>SP21</u> Economic development xx	
Policy DM21 SP22 Retention of employment sites	
Policy DM24 <u>SP23</u> Sustainable transportxx	
Policy H1 Housing site allocations	
Policy H2 Broad locations for housing growthxx	

oourhood hity with R <u>MX1,</u> EMP1(1) ence	
l plan is haring	
	To reflect amendments to the structure of the Local Plan.

		Policy OS1 Open space allocations	
		Policy GT1 Gypsy and Traveller site allocations	. xx
		Policy RMX1 Retail and mixed use site allocations	. xx
		Policy EMP1 Employment site allocations	
		Policy ID1 Infrastructure delivery	
	5.	Spatial Policies Strategic Site Policies	.xx
		Detailed site allocation policies for housing	
		Policy H1(1) Bridge Nursery, London Road, Maidstone	
		Policy H1(2) East of Hermitage Lane, Maidstone	
		Policy H1(3) West of Hermitage Lane, Maidstone	
		Policy H1(4) Oakapple Lane, Barming	
		Policy H1(5) Langley Park, Sutton Road, Boughton Monchelsea	
		Policy H1(6) North of Sutton Road, Otham	
		Policy H1(7) North of Bicknor Wood, Gore Court Road, Otham	
		Policy H1(8) West of Church Road, Otham	
		Policy H1(9) Bicknor Farm, Sutton Road, Otham	
		Policy H1(10) South of Sutton Road, Langley	
		Policy H1(11) Springfield, Royal Engineers Road and Mill Lane, Maidstone	
		Policy H1(12) 180-188 Union Street, Maidstone	
		Policy H1(13) Medway Street, Maidstone	
		Policy H1(14) American Golf, Tonbridge Road, Maidstone	. XX
		Policy H1(15) 6 Tonbridge Road, Maidstone	
		Policy H1(16) Slencrest House, 3 Tonbridge Road, Maidstone	
		Policy H1(17) Laguna, Hart Street, Maidstone	
		Policy H1(18) Dunning Hall (off Fremlin Walk, Week Street, Maidstone	
		Policy H1(19) 18-21 Foster Street, Maidstone	
		Policy H1(20) Wren's Cross, Upper Stone Street, Maidstone	
		Policy H1(21) Barty Farm, Roundwell, Thurnham	
		Policy H1(22) Whitmore Street, Maidstone	
		Policy H1(23) North Street, Barming	
		Policy H1 (24) Postley Road, Tovil	
		Policy H1(25) Bridge Industrial Centre, Wharf Road, Tovil	
		Policy H1(26) Tovil Working Men's Club, Tovil Hill, Maidstone	
		Policy H1(27) Kent Police HQ, Sutton Road, Maidstone	
		Policy H1(28) Kent Police training school, Sutton Road, Maidstone	
		Policy H1(29) New Line Learning, Boughton Lane, Maidstone	
		Policy H1(30) (29) West of Eclipse, Maidstone	
		Policy H1(31) <u>30)</u> Bearsted Station goods yard, Bearsted	
		Policy H1 (32) (31) Cross Keys, Bearsted	
		Policy H1 (33) (32) South of Ashford Road, Harrietsham	
		Policy H1(34) (33) Mayfield Nursery, Ashford Road, Harrietsham	
		Policy H1 (35) (34) Church Road, Harrietsham	
		Policy H1(36) (35) Old School Nursery, Station Road, Headcorn	
		Policy H1 (37) (36) Ulcombe Road and Mill Bank, Headcorn	
		Policy H1 (38) (37) Grigg Lane and Lenham Road, Headcorn	
		Policy H1(39) (38) South of Grigg Lane, Headcorn	
		Policy H1 (40) (39) Knaves Acre, Headcorn	
		Policy H1(41) (40) North of Lenham Road, Headcorn	. XX
		Policy H1(42) (41) Tanyard Farm, Old Ashford Road, Lenham	
		Policy H1 (43) <u>(42)</u> Glebe Gardens, Lenham	
		Policy H1(44) (43) Howland Road, Marden	
		Policy H1 (45) (44) Stanley Farm, Plain Road, Marden	
		Policy H1(46) (45) The Parsonage, Goudhurst Road, Marden	
		Policy H1(47) (46) Marden Cricket and Hockey Club, Stanley Road, Marden	. XX



r	
	Policy H1 (48) (47) South of the Parsonage, Goudhurst Road, Marden xx
	Policy H1 (49) <u>(48)</u> Hen and Duckhurst Farm, Marden Road, Staplehurst xx
	Policy H1 (50) <u>(49)</u> Fishers Farm, Fishers Road, Staplehurstxx
	Policy H1 (51) <u>(50)</u> North of Henhurst Farm, Staplehurstxx
	Policy H1 (52) <u>(51)</u> Hubbards Lane and Haste Hill Road, Loosexx
	Policy H1(53) Boughton Lane, Boughton Monchelsea and Loose
	Policy H1(54) (52) Boughton Mount, Boughton Lane, Boughton Monchelsea.xx
	Policy H1(55) (53) Junction of Church Street and Heath Road, Boughton Monchelsea xx
	Policy H1(56) (54) Lyewood Farm, Green Lane, Boughton Monchelsea xx
	Policy H1 (57) (55) Hubbards Lane, Loose
	Policy H1 (58) (56) Linden Farm, Stockett Lane, Coxheath xx
	Policy H1 (59) (57) Heathfield, Heath Road, Coxheathxx
	Policy H1 (60) (58) Forstal Lane, Coxheathxx
	Policy H1 (61) (59) North of Heath Road (Older's Field), Coxheathxx
	Policy H1 (62) Clockhouse Farm, Heath Road, Coxheathxx
	Policy H1 (63) East of Eyhorne Street, Eyhorne Street, Hollingbourne xx
	Policy H1(64) (62) West of Eyhorne Street, Eyhorne Street, Hollingbourne xx
	Policy H1 (65) (63) Adjacent to the The Windmill PH, Eyhorne Street, Hollingbournexx
	Policy H1 (66) (64) Brandy's Bay, South Lane, Sutton Valence
	Policy H1 (67) (65) Vicarage Road, Yaldingxx
	Policy H1 (68) <u>(66)</u> Bentletts Yard, Claygate Road, Laddingfordxx
	Detailed policies for broad locations for housing growthxx
	Policy H2(1) Maidstone town centrexx
	Policy H2(2) Invicta Park Barracks, Maidstonexx
	Policy H1(3) Lenhamxx
	Detailed site allocations for Gypsy and traveler accommodationxx
	Policy GT1(1) The Kays, Heath Road, Linton xx
	Policy GT1(2) Greenacres (Plot 5), Church Lane, Boughton Monchelsea xx
	Policy GT1(3) Chart View, Chart Hill Road, Chart Suttonxx
	Policy GT1(4) Land at Blossom Lodge, Stockett Lane, Coxheath xx
	Policy GT1(5) Little Boarden, Boarden Lane, Headcornxx
	Policy GT1(6) Rear of Granada, Lenham Road, Headcornxx
	Policy GT1(7) The Chances, Lughorse Lane, Hunton xx
	Policy GT1(8) Kilmwood Farm, Old Ham Lane, Lenhamxx
	Policy GT1(9) 1 Oak Lodge, Tilden Lane, Mardenxx
	Policy GT1(10) The Paddocks, George Street, Staplehurstxx
	Policy GT1(11) Bluebell Farm, George Street, Staplehurst
	Policy GT1(12) Cherry Tree Farm, West Wood Road, Stockbury xx
	Policy GT1(13) Flips Hole, South Street Road, Stockbury
	Policy GT1(14) The Ash, Yelsted Road, Stockburyxx
	Policy GT1(15) Hawthorn Farm, Pye Corner, Ulcombexx
	Policy GT1(16) Neverend Lodge, Pye Corner, Ulcombe
	Detailed site allocation policies for retail and mixed use
	Policy RMX1(1) Newnham Park, Bearsted Road, Maidstonexx
	Policy RMX1(2) Maidstone East and former Royal Mail Sorting Office, Sandling Road, Maidstone xx
	Policy RMX1(3) King Street car park and former AMF Bowling Site, Maidstonexx
	Policy RMX1(4) Former Syngenta works, Hampstead Lane, Yaldingxx
	Policy RMX1(5) Baltic Wharfxx
	Policy RMX1(6) Mote Road, Maidstone
	Detailed site allocation policies for employment xx
	Policy EMP1(1) Mote Road, Maidstonexx
	Policy EMP1(21) West of Barradale Farm, Maidstone Road, Headcorn xx
	Policy EMP1(3-2) South of Claygate, Pattenden Lane, Mardenxx
	Policy EMP1(4-3) West of Wheelbarrow Industrial Estate, Pattenden Lane, Marden xx
	Policy EMP1(54) Woodcut Farm, Ashford Road, Bearstedxx



6. Development management policies for Maidstone Boroughxx Policy DM1 Principles of good designxx Policy DM2 Sustainable designxx Policy DM3 Historic and <u>N</u> atural environmentxx Policy DM4 Development affecting designated and non-designated heritage assets xx
Policy DM2 Sustainable designxx Policy DM3 Historic and <u>N</u>atural environmentxx
Policy DM3 Historic and <u>N</u> atural environmentxx
Policy DM4 Development affecting designated and non-designated heritage assets xx
Policy DM4 DM5 Development on brownfield landxx
Policy DM5 <u>DM6</u> Air qualityxx
Policy DM6 <u>DM7</u> Non-conforming usesxx
Policy <u>DM7</u> <u>DM8</u> External lightingxx
Policy DM8 DM9 Residential extensions, conversions and redevelopment within the built up area xx
Policy DM9 DM10 Residential premises above shops and businesses xx
Policy DM10 <u>DM11</u> Residential garden land xx
Policy DM 1212 Density of housing developmentxx
Policy DM 1 4 <u>13</u> Local needs housingxx
Policy DM 15<u>14</u> Nursing and care homesxx
Policy DM1615 Gypsy, Traveller and Travelling Showpeople accommodation xx
Policy DM 17<u>16</u> Town centre usesxx
Policy DM 1817 District centres, local centres and local shops and facilities xx
Policy DM 1918 Signage and shop frontsxx
Policy DM2219 Open space and recreationxx
Policy DM2320 Community facilities
Policy DM <u>2521</u> Public <u>Sustainable</u> Transportxx
Policy DM2622 Park and ride sites
Policy DM 2723 Parking standardsxx
Policy DM2824 Renewable and low carbon energy schemes
Policy DM2925 Electronic communications
Policy DM 30 26 Mooring facilities and boat yards
7. Development management policies for the town centre
Policy DM 3127 Primary shopping frontagesxx
Policy DM 3228 Secondary shopping frontagesxx
Policy DM 3329 Leisure and community uses in the town centre
8. Development management policies in the countrysidexx
Policy DM 3 4 <u>30</u> Design principles in the countrysidexx
Policy DM 35 31 Conversion of rural buildings
Policy DM 36 32 Rebuilding and extending dwellings in the countryside xx
Policy DM 37 33 Change of use of agricultural land to domestic garden land. xx
Policy DM 38<u>34</u> Accommodation for agricultural and forestry workers xx
Policy DM 39 35 Live-work unitsxx
Policy DM40 <u>36</u> New agricultural buildings and structures
Policy DM4137 Expansion of existing businesses in rural areas
Policy DM4238 Holiday caravan and camp sites
Policy DM4339 Caravan storage in the countrysidexx
Policy DM4440 Retail units in the countryside
Policy DM45 <u>41</u> Equestrian development
9. Monitoring and Reviewxx
Policy LPR1 Local Plan Review